

Online Auction Bidders Agreement

Buyer agrees to immediately enter into the Real Estate Auction Purchase Contract approved by Seller, if declared the high bidder (winning bidder) by the auctioneer during the following auction:

AUCTION FOR – Hamid Alami

AUCTION LOCATION – Online at www.UCGunterRealty.HiBid.com

AUCTION DATE - Monday, March 31st, 2025 at 4 PM

*** Bids at 4 PM extend auction 2 minutes, and each bid during extension(s) restart 2-minute extension See Paragraph 15 that addresses the <u>"SOFT CLOSE".</u>

<u>AUCTIONEER</u> – Lanny Gunter (Broker/Auctioneer) of United Country Gunter & Associates located at 1103 Little St., Suite 3, Camden, SC 29020 (803-549-5322) has contracted with "Seller" to offer to sell at public auction certain real property.

<u>AUCTIONEER</u> – Matt Gallimore (Auctioneer/Real Estate Agent) United Country Gunter & Associates located at 1103 Little St., Suite 3, Camden, SC 29020 (803-549-5322) has contracted with "Seller" to offer to sell at public auction certain real property.

OFFERING -

Legally described as:

Consisting of +/- 0.80 acres and improvements; Parcel ID: 229-10-03-045 & 229-10-03-048; Deed Book: 1217, Page: 1348

Address:

460 Broad St., Sumter, SC 29150

- Online Bidding Open NOW
- Online Bidding Closes on Monday, March 31st, 2025 at 4 PM (EST)

Bidder agrees that they have read and fully understand the Online Auction Bidders Agreement and the Terms and Conditions of this auction.

It is solely bidders' responsibility to contact the auction company at (803) 549-5322 with any questions regarding the auction, purchase agreement, or terms & conditions, prior to placing any bids in said auction.

Auction Terms & Conditions

- 1) **Seller Confirmation Auction:** The property is being offered in a Online Only Auction, with all bids being subject to the Seller's approval.
- 2) Bidding Registration: Online Bidder hereby agrees that they must be properly registered for the online auction. If you need assistance with registration, contact our office United Country | Gunter & Associates at (803) 549-5322. You can also email Kayla Minors at Kayla.Minors@Gunter-Realty.com or email Lanny Gunter at Lanny.Gunter@Gunter-Realty.com. Seller(s) may at their sole discretion request additional registration requirements from any bidder unknown to them or the auction company.
- 3) **Bidding Opens/Closes:** The Online Only Auction bidding shall be opened and begin closing on the dates and times stated above, subject to the soft close feature as outlined below in (#15).
- 4) **Property Preview Dates:** It is highly recommended that all bidders personally inspect the property prior to placing any bids in the auction. Property inspections are the sole responsibility of the bidders. The property may also be inspected by scheduling an appointment with the Auction Company at (803) 549-5322, Auctioneer Lanny Gunter at (803) 445-4377, or Realtor Matt Gallimore (540) 239-2585.
- 5) **No Financing Contingency:** By participating in this auction, bidders hereby agree that their bid shall **NOT** be subject to the bidder's ability to obtain financing. Financing is NOT a contingency in the purchase agreement. However, if a bidder decides to purchase property with a loan, they should make sure they are approved for a loan and that lender is capable of completing on or before closing date.
- 6) Purchase Contract: Winning bidder hereby agrees to enter into the Real Estate Auction Purchase Contract which has been approved by the Seller, immediately upon being declared the Successful Bidder by the Auctioneer. Upon the close of the auction the winning bidder will be forwarded via email an Auction Real Estate Sales Contract to purchase the property. A signed copy of the Auction Real Estate Sales Contract must be received by United Country | Gunter & Associates no later than 24 hours from the time said Purchase Contract was sent to the winning bidder. The Auction Real Estate Sales Contract may be e-signed, hand delivered, faxed, or scanned and emailed. A sample purchase contract is available for review online prior to placing any bids in the auction.

- 7) **Earnest Money Deposit:** A <u>\$20,000</u> non-refundable deposit will be wire transferred or hand delivered in the form of certified funds to United Country | Gunter & Associates no later than 48 hours following the close of auction. See closing agents contact information below. The balance of the purchase price will be due in full at closing.
- 8) **Closing:** Closing shall be on or before **Friday, May 30**th, **2025**. Buyers will be afforded the opportunity to close via email, mail, and wire transfer of certified funds.
- 9) **Easements:** The sale of the property is subject to any and all easements of record.
- 10) **Survey:** A survey may need to be completed and approved by the County prior to the closing of the property. The costs associated with the survey and approval with the county will be the sole responsibility of the buyer.
- 11) **Possession:** Possession of the property will be given upon payment in full of the purchase price and transfer of title, at closing.
- 12) **Deed:** Seller shall execute a general warranty deed conveying the property to the buyer(s).
- 13) **Taxes:** Seller shall pay any previous year's taxes (if due), and the current year's real estate taxes shall be prorated to the date of closing.
- 14) Online Auction Technology (Disclaimer): Under no circumstances shall Bidder have any kind of claim against United Country Gunter & Associates Broker of record, or anyone else, if the Internet service fails to work correctly before or during the auction. Online bidding is subject to technology faults and issues which are outside the control of the auction company. Bidder(s) are encouraged to use the "Maximum Bid" feature on the bidding platform and lock in their maximum bid amount if they are concerned about technology failure during the auction. The SELLER and/or Auction Company reserves the right to (pause) the online auction bidding in the event of any internal or external technology failure, to preserve the integrity of the auction event and maintain a fair and impartial bidding environment.
- 15) **Soft Close:** If a bid is received within the last 2 minutes of the auction, the auction close time will automatically extend 2 minutes to allow other bidders an opportunity to competitively bid prior to the auction closing. This feature eliminates "snipers" and encourages fair and impartial bidding from all participants.
- 16) **Disclaimer:** All information provided is believed to be accurate; however, no liability for its accuracy, errors or omissions is assumed. All lines drawn on maps, photographs, etc. are approximate. Buyers should verify the information to their satisfaction. Information is subject to change without notice. There are no warranties either expressed or implied pertaining to this property. Real estate is being sold "As-Is, Where-Is" with NO warranties expressed or implied. Please make all inspections and have financing arranged prior to the end of bidding. The Auctioneer reserves the right to bid on behalf of the Seller up to, but

not beyond the Seller's reserve price (if applicable). The property is available for and subject to sale prior to auction. By participating in this auction, Buyers hereby acknowledge that any bid(s) placed by them is a binding agreement to purchase the property, subject to the bid being approved by Seller (if applicable).

- 17) **Buyer's Broker Fee:** A Buyer's Broker Fee of 2% (of the High Bid Price) is offered to SC State Licensed Real Estate Brokers under the following conditions: Buyer's agent must contact the Auction company, submit a Broker Participation Form signed by the buyer, and register buyer 48 hours prior to auction date. If these steps have not been completed, no broker participation fee will be paid.
- 18) **Pre-Auction Sales:** As an agent for the Seller, the Auctioneer must present any and all bona fide written offers to the Seller, which may be created outside of the online bidding platform. Therefore, all properties are subject to pre-auction sales. Pre-auction offers must meet all off the auction terms and conditions and must be submitted to the Auctioneer on the Auction Real Estate Sales Contract, along with the required earnest deposit. Properly submitted offers will be presented to the Seller in a timely manner. Seller may accept or reject such offer at their sole and absolute discretion. When a pre-auction offer is submitted, all properly registered online bidders will be notified that "an offer" has been submitted and on which specific property, however the amount of the offer shall remain confidential. All pre-auction offers must allow a minimum of 24 hours for seller's acceptance. A Broker Fee of 2% (of High Bid Price) is offered to a cooperating SC State Licensed Real Estate Broker on any pre-auction offers that are properly completed and submitted on the appropriate forms provided by the auction company.
- 19) **Personal Property:** Personal property that conveys is listed in the Bidder Packet on Page #12 20

Lanny Gunter – United Country Gunter & Associates

Owner, Real Estate Broker, Auctioneer 1103 Little St., Suite 3 Camden, SC 29020 803-445-4377 Lanny.Gunter@Gunter-Realty.com

Individual State License #'s

South Carolina Real Estate Broker License #	88175
South Carolina Auctioneer License #	4883
Georgia Real Estate Broker License #	413226

Firm State License #'s

South Carolina Real Estate Firm License #	23147
South Carolina Auction Firm License #	4229
Georgia Real Estate Firm License #	78951

Matt Gallimore - United Country Gunter & Associates

Real Estate Agent, Auctioneer 1103 Little St., Suite 3 Camden, SC 29020 540-239-2585 Gallimore.matt@gmail.com

Individual State License #'s

martia da ordato ziocinocii o	
Virginia Auctioneer License #	2907004059
Virginia Real Estate Broker License #	0225062681
North Carolina Auctioneer License #	10250
North Carolina Real Estate Broker License #	311692
Tennessee Auctioneer License #	7095
Tennessee Real Estate Broker License #	350819
South Carolina Auctioneer License #	4757
South Carolina Real Estate Sales Person License #	139344
Florida Real Estate Sales Person License #	SL3618959
Florida Auctioneer License #	AU5414

Firm State License #'s

Virginia Auction Firm License #	2906000294
Virginia Real Estate Firm License #	0226000240
North Carolina Auction Firm License #	10299
North Carolina Real Estate Firm License #	C35716
Tennessee Real Estate Firm License #	263941
South Carolina Auction Firm License #	4208



Aerial

Auction Services



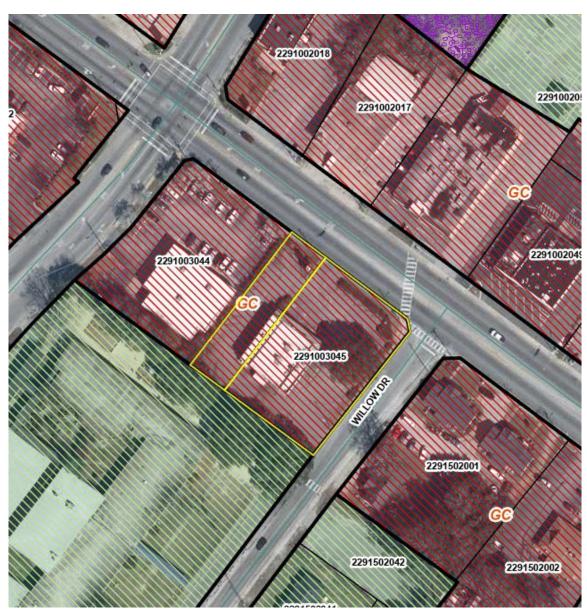
** Aerial and contour map show approximate boundaries. Use for illustration purposes only. Refer to survey for exact boundaries. **



Zoning

Zoned (GC) General Commercial District

Auction Services




** Aerial and contour map show approximate boundaries. Use for illustration purposes only. Refer to survey for exact boundaries. **



Contour

Auction Services



** Aerial and contour map show approximate boundaries. Use for illustration purposes only. Refer to survey for exact boundaries. **



Neighborhood

460 Broad St., Sumter, SC 29150

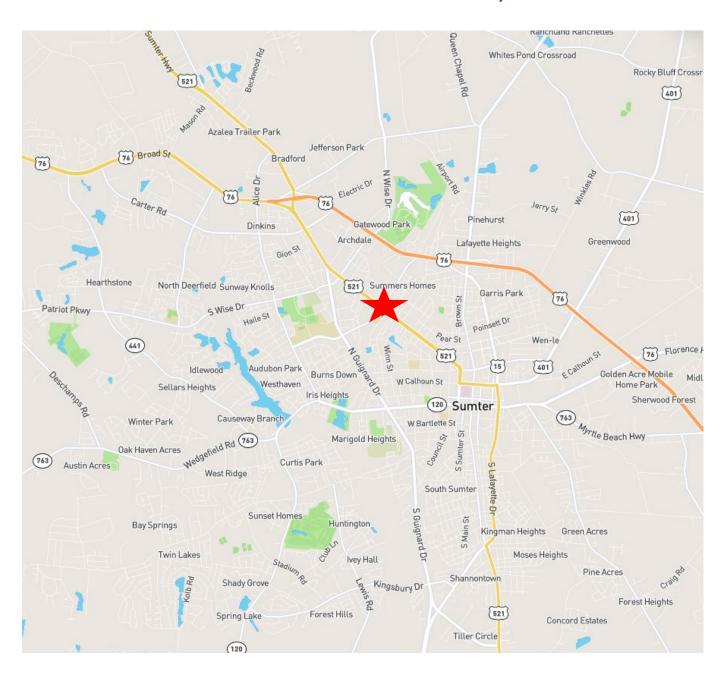


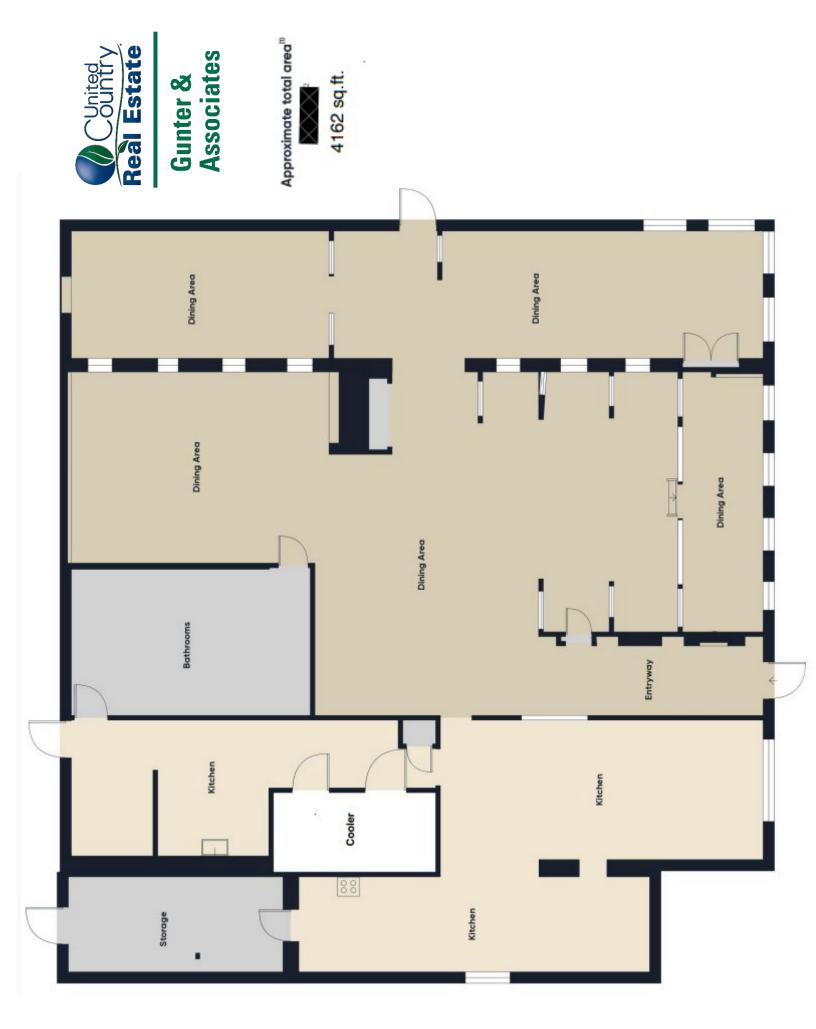


y Location

Auction Services

460 Broad St., Sumter, SC 29150





The following personal property conveys with property owned by Hamid Alami:

- ~ 30 Tables
- ~ 20 Booths
- 80 Chairs
- Ice machine
- Pizza oven
- Deep fryer
- Refrigerated prep stations
- Food/salad bars
- Deep freezer
- Steel prep stations
- Jukebox
- Coca-Cola machine

I certify that I am the owner of the personal property listed above

hamid alami



Ice machine



Refrigerated prep station



Steel prep table



Deep fryer

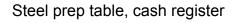
hamid alami





Steel prep tables, Pepsi chalkboard, microwave, fan, dough sheeters, shelving







Pizza oven, trash can, plates, prep table

hamid alami



Steel prep table, fan, shelving



Refrigerated prep station, chair, fan



Chest freezer



Refrigerated prep station

hamid alami



Pizza oven



Steel prep station, plates, trash can





Food buffet station



Salad bar station

hamid alami





Dining table with chairs and 2 booths

Dining tables and chairs



Dining tables and chairs



Dining table chairs, vintage signs

hamid alami





Two dining tables/chairs, six booths

Carousel horse decoration



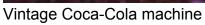
Booth, carousel and vintage sign



Booths, and vintage signs

hamid alami







Jukebox



Vintage neon signs



Vintage ticket booth and movie sign

hamid alami





Jukebox, Coca-Cola machine, vintage signs

Vintage scale



Vintage neon signs

hamid alami

H.S. Willow, R.L.S. Port of Tax Map No. Filo No. 86-45 229-10-03-044

Honor O. Hnegory Regard andder 9/25/80

Sumter County, SC

Summary

 Parcel Number
 229-10-03-045

 Legal Description
 Z41-398.578 AC

 District
 17 - City of Sumter

Neighborhood COM, MILLER, BROAD TO BULTM

Location Address 460 BROAD ST SUMTER 29150

Plat Book/Page

View Map

Owners

PIZZA LANE LLC 460 BROAD ST SUMTER SC 29150

Valuation

Year	2024	2023	2022	2021
Market Land Value	\$94,740	\$94,743	\$94,743	\$94,743
+ Market Improvement Value	\$173,755	\$180,445	\$180,445	\$180,445
+ Market Misc Value	\$6,690	\$0	\$0	\$0
= Total Market/Exemption Value	\$275,185	\$275,188	\$275,188	\$275,188
Assessed Land Value	\$5,680	\$5,690	\$5,690	\$5,690
+ Assessed Improvement Value	\$10,430	\$10,830	\$10,830	\$10,830
= Total Assessed Value	\$16,510	\$16,520	\$16,520	\$16,520

Legal Residence Form

Mailing Address Change

Military Non-Resident

Apply for Ag Special Assessment

Buildings

EffectiveYearBuilt	1986	Extended	COVERED PORCH-FIN-COMM (544.52) ENCLOSED PORCH-FIN-
Full Baths	0	Description	COMM (82.08) MAIN AREA-HIGH RATE (4161.8) OPEN PORCH-
Improvement Code	C19_D6		FIN-COMM (303.4) UTILITY- FIN-COMM (200)
Improvement Description	RESTAURANTS-CAFETERIAS	Exterior Walls	BRICK ON WOOD OR MASONRY
Is Mobile Home	False	Number Of	0
Total Baths	0	Fireplaces	
Total Rooms		Foundation	SLAB
Actual Year Built	1979	Roof Cover	BUILT UP - TAR & GRAVEL
Bedrooms		Roof Type	FLAT
Main Fin. Area	4162	Floor	CONCRETE & ASPHALT TILE with 50% CARPET AND UNDERL
		Heating	TABLE 104- Heat & Air

Miscellaneous Improvement Information

Description	Size	Units	Market Value
PAVEMENT ASPHALT GOOD	0 x 0	19000	6210
FENCE CHAINLINK 5'	0 x 0	155	480

Tax information

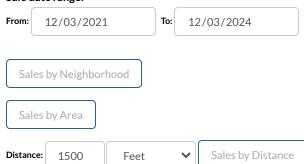
Click here to view the Tax Collector website.

Sales

Sale Date	SalePrice	Grantee	Land Only Sale	Deed Type
12/10/2015	\$350,000	PIZZA LANE LLC	Q	SALE BY DEED
1/1/1005	\$n	LANE WILLE W	C	

Recent Sales in Area

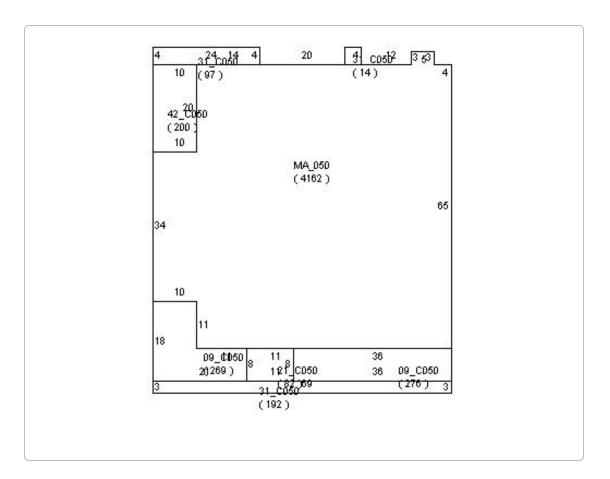
Sale date range:



Мар



Sketches



No data available for the following modules: Tax History.

Sumter County makes every effort to produce the most accurate information possible. No warranties, expressed or implied, are provided for the data herein, its use or interpretation.

| <u>User Privacy Policy</u> | <u>GDPR Privacy Notice</u>
Last Data Upload: 12/3/2024, 12:34:41 AM

Contact Us



Sumter County, SC

Summary

Parcel Number229-10-03-048Legal DescriptionPB86-1520 0.22 ACDistrict17 - City of Sumter

Neighborhood COM, MILLER, BROAD TO BULTM

Location Address BROAD ST Sumter County

Plat Book/Page

View Map

Owners

PIZZA LANE LLC 460 BROAD ST SUMTER SC 29150

Valuation

Year	2024	2023	2022	2021
Market Land Value	\$36,380	\$36,375	\$36,375	\$36,375
+ Market Improvement Value	\$O	\$7,800	\$7,800	\$7,800
+ Market Misc Value	\$7,800	\$0	\$0	\$0
= Total Market/Exemption Value	\$44,180	\$44,175	\$44,175	\$44,175
Assessed Land Value	\$2,180	\$2,180	\$2,180	\$2,180
+ Assessed Improvement Value	\$0	\$470	\$470	\$470
= Total Assessed Value	\$2,650	\$2,650	\$2,650	\$2,650

Legal Residence Form

Mailing Address Change

Military Non-Resident

Apply for Ag Special Assessment

Miscellaneous Improvement Information

Description	Size	Units	Market Value	
PAVEMENT ASPHALT GOOD	0 x 0	7800	7800	

Tax information

Click here to view the Tax Collector website.

Sales

Sale Date	SalePrice	Grantee	Land Only Sale	Deed Type
12/10/2015	\$350,000	PIZZA LANE LLC	S	SALE BY DEED
1/1/1995	\$0	LANE BILLY W	С	

Recent Sales in Area

Sale date range:



Мар



No data available for the following modules: Buildings, Tax History, Sketches.

Sumter County makes every effort to produce the most accurate information possible. No warranties, expressed or implied, are provided for the data herein, its use or interpretation. | <u>User Privacy Policy</u> | <u>GDPR Privacy Notice</u> <u>Last Data Upload: 12/3/2024, 12:34:41 AM</u> Contact Us



Zoning Ordinances

ARTICLE TWO ESTABLISHMENT OF ZONING DISTRICTS AND MAPS

SECTION A: ZONING DISTRICTS

2.a.1. In order to implement the Sumter City-County Comprehensive Plan, the City of Sumter is hereby divided into the following zoning and development districts:

a.	Residential Districts Shall be Identified as Follows:	Map Symbols
	Single-Family Residential District	R-15
	Single-Family Residential District	R-9
	Single-Family Residential District	R-6
	General Residential District	GR
	Residential Multi-Family District	RMF
b.	Non-Residential Districts:	
	Professional Office District	PO
	Neighborhood Commercial District	NC
	Limited Commercial District	LC
	General Commercial District	GC
	Central Business District	CBD
	Light Industrial and Wholesale District	LI-W
	Heavy Industrial District	HI
	Conservation-Preservation District	CP
	Agricultural Conservation District	AC
c.	Special Purpose Districts:	
	Airfield Compatibility District	APZ/DNL
	Planned Development	PD
	Highway Corridor Protection District	HCP
d.	Overlay Districts:	
	Hampton Park Design Review District	HP
	Downtown Design District	DT
	6	

2.a.2. The minimum area of any free-standing zoning area will be 2.0 acres. Free-standing zoning areas are areas where common types of zoning are contiguous. Those common types include commercial (GC, LC, NC, and PO), Industrial (HI and LI), Residential (R-15, R-9, R-6, GR, and RMF), Planned Development (PD), Agricultural (AC), and Conservation Preservation (CP).

SECTION B: ZONING DISTRICT BOUNDARIES AND OFFICIAL MAP(S)

- **2.b.1.** Official Zoning & Development Standards Map(s): The boundaries of the zoning districts are shown on a map(s) entitled "Official Zoning and Development Standards Map(s), City of Sumter, South Carolina, which together with all explanatory matter is adopted by reference and declared to be a part of this Ordinance. The Official Zoning and Development Standards Map for the City of Sumter shall be identified by the signature of the Mayor of the City of Sumter, and attested to by the City Clerk. The Official Zoning and Development Standards Map(s) shall record the original date of adoption with each revision so noted on the Map(s).
 - a. Regardless of the existence of the purported copies of the Official Zoning and Development Standards Map(s) which may from time to time be made, sold, or published, or the FIRM Boundary Maps, the Official Map(s) shall be located in the Clerk of Council office for the City of Sumter, and the offices of the Sumter City-County Planning Commission. The Official Zoning and Development Standards Map(s) for the City and/or County of Sumter shall be the final authority as to the current zoning status of the lands, water areas, buildings, and other structures in the City of Sumter.
- **2.b.2.** Federal Emergency Management Agency (FEMA) Flood Insurance Rate Maps (FIRM) City of Sumter, South Carolina, and, Sumter County, South Carolina, (Unincorporated Areas): Referenced as Community-Panel Numbers 450184 001-0004 Map Revised December 18, 1981, and Community Panel Numbers 450182 0025-0275 Effective Date: January 5, 1989, are hereby adopted for use in the implementation of this Ordinance. Future revisions are adopted as published and become effective on map date or as soon as received, whichever in later.
- **2.b.3.** Interpretations of the Boundaries on the Official Map(s): Where boundaries of districts are shown on the official Zoning and Development Standards Map(s) or the FIRM maps, the following rules shall apply:
 - a. Boundaries indicated as approximately following the center line of streets, highways, or roads, shall be construed to follow such center lines;
 - b. Boundaries indicated as approximately following platted lot lines shall be construed as following platted lot lines;
 - c. Boundaries indicated as approximately following political boundaries shall be construed as following such lines;
 - d. Boundaries indicated approximately as parallel to or extension of features in the abovementioned items shall be so construed;
 - e. Boundaries indicated as following approximately the centerline of waterways, creeks, ditches, shall be construed as following such lines;

- f. Distances not specifically indicated on the Official Zoning and Development Standards Map(s) shall be determined by the scale of the Map(s);
- g. Where physical or cultural features existing on the ground are at a variance with those shown on the Official Zoning and Development Standards Map(s), or other circumstances covered in the above-mentioned items, the Sumter City-County Board of Zoning Appeals shall interpret the district boundaries;
- **2.b.4.** Amendments to the Official Zoning & Development Standards Map(s): If, in accordance with the provisions of this Ordinance and *S.C. 6-29-720*, changes are made in district boundaries or other matters portrayed on the Official Zoning and Development Standards Map(s), such changes shall be entered on the Map(s) promptly after the amendments have been made by the Sumter City Council. No amendments to this Ordinance which involve matters portrayed on the Map(s) shall become effective until after such changes have been made on the said Map(s).
- **2.b.5. Annexation Zoning:** All territory which may hereafter be granted or annexed to the City of Sumter, shall be classified automatically in the zoning which it was previously zoned in the unincorporated portion of Sumter County. However, the applicant or owner of said property may request and/or City Council may designate a zoning district that is compatible with existing surrounding land uses and supports the Comprehensive Plan, at the time of annexation. Such changes in zoning which emerge with annexation of property into the City must be accompanied with the recommendation from the Sumter City-County Planning Commission.

SECTION I: GENERAL COMMERCIAL (GC) DISTRICT

- **3.i.1. Purpose:** This district is to accommodate the broadest possible range of commercial uses, determined principally by market conditions, while protecting the environment from potentially objectionable uses.
- **3.i.2. Permitted:** Within the GC District, a building, structure or premise shall be used only for the purposes identified by a 'P' on the GC column of *Exhibit 5* of this Ordinance.
- **3.i.3.** Conditional Uses: Review and approval by the Staff of the Sumter City-County Planning Commission in accordance with *Article 5.b.1*. shall be a prerequisite to the issuance of a building permit for any conditional use identified by a 'C' on the GC column of *Exhibit 5* of this Ordinance.
- **3.i.4. Special Exceptions:** Review and approval by the Sumter City–County Zoning Board of Appeals in accordance with *Article 5.b.2*. shall be a requirement before any uses identified by an 'S' on the GC column of *Exhibit 5* of this Ordinance.
- **3.i.5. Development Standards:** Notwithstanding development standards set forth elsewhere by this Ordinance, the following minimum requirements shall apply within the GC District.

a. Lot Requirement (Minimum)

Width: 0 ft. for commercial development (Lot width is measured by the linear feet required at the building setback line):

Lot Size: minimum lot size for residential use is 6,000 sq. ft.

Depth: N/A

b. Yard and Building Set Back Requirements (Minimum)

	Front Yard Setback
From Local/Collector Streets	35 ft.

(Note: The front yard setback is 20 feet if the street is an arterial street when off-street parking is provided on the side or rear of a building; 45 feet if the parking is located in front of the building).

	Side Yard Setback
From abutting Residential Districts	50 ft.
From abutting Non-Residential Districts	0 ft.
For Residential Uses	8 ft.
	Rear Yard Setback
From abutting Non-Residential Districts	20 ft.
From abutting Residential Districts	50 ft.

c. Building Requirements (Maximum)

Building Height	60 ft
Impervious Surface Ratio	92%
Floor Area Ratio	N/A

- d. **Off-street Parking Requirements:** Off-street parking requirements for uses permitted herein or conditionally allowed by action of the Sumter City-County Planning Commission are established in *Article 8.j.*
- e. **Landscaping Requirements:** Landscaping requirements for uses permitted herein or conditionally allowed by action of the Sumter City-County Planning Commission are established in *Article 8.d.*

SECTION J: RESERVED

Assessor's Endorsement 12/11/2015 02:31:11 PM *Curtis and Croft, LLC	BOOK: 1217 PGS: 1348 - 1351 D December 10, 2015 11:00:19 AM Pgs 4 Rec: \$10.00 Total: \$1,305.00 Cnty:\$385.00 State: \$910.00 Cons: \$350,000.00 VICKI M. MCCARTHY - REGISTER OF DEEDS SUMTER COUNTY BY: RBC
325 W. Calhoun Street Sumter, SC 29150 File No. Curtis & Croft 2015-251	Auditor's Endorsement 12/16/2015 11:14:10 AM Auditor's A. McCarto
State of South Carolina) TITLE TO REAL ESTATE

)

County of Sumter

KNOW ALL MEN BY THESE PRESENTS, that Billy W. Lane A/K/A Willie W. Lane, (hereinafter called "Grantor"), in consideration of Five Dollars (\$5.00), and other good and valuable consideration, to the Grantor in hand paid at and before the sealing of these presents, by Pizza Lane, LLC (hereinafter called Grantee) in the State aforesaid, the receipt and sufficiency of which is hereby acknowledged, has granted, bargained, sold, and released, and by these presents does grant, bargain, sell and release unto Pizza Lane, LLC, its successors and/or assigns, forever, in fee simple, together with every contingent remainder and right of reversion, the following described property, to wit:

See Attached "Exhibit A" for Legal Description

This conveyance is made subject to any restrictions, reservations, zoning ordinances or easements that may appear of record on the recorded plats or on the premises.

TOGETHER with all and singular the rights, members, hereditaments and appurtenances to said premises belonging or in any wise incident or appertaining;

TO HAVE AND TO HOLD all and singular the premises before mentioned unto the Grantee, and the Grantee's heirs and assigns forever.

And the Grantor does hereby bind the grantor and the grantor's heirs or successors, executors and administrators to warrant and forever defend all and singular said premises unto the Grantee and the Grantee's heirs or successors and against every person whomsoever lawfully claiming or to claim the same or any part thereof.

Any reference to this instrument to the singular shall include the plural, and vice versa. Any reference to one gender shall include the others, including the neuter.

Such words of inheritance shall be applicable as are required by the gender of the Grantee.

WITNESS the Grantor's hands and seals this the 9th day of December, 2015.

SIGNED, SEALED AND DELIVERED in the presence of: Witness #1 Printed Name Witness #2 Printed Name William H. Croft	,	Billy W. Lane A/K/A Willie W. Lane
State of South Carolina)	A also assila damana
County of Sumter)	Acknowledgment

I, the undersigned, a Notary Public do hereby certify that **Billy W. Lane A/K/A Willie W. Lane** personally appeared before me this day and acknowledged the due execution of the foregoing instrument.

Vitness my hand and official seal this the 9th day of December, 2015.

Notary Public for South Carolina My commission Expires: 02/02/2022

Grantee's Address: 460 Broad Street

Sumter SC 29150

STATI	E OF SOUTH (CAROLINA)	
) AFFIDAV	IT
COUN	TY OF SUM	ΓER)	
PERSO	NALLY appeared	hefore me the undersign	ned, who being duly sworn, d	enoses and says:
l.			wit and I understand such inf	
2.				ing Sumter County Tax Map Number
3.	229-10-03-04- &		y Billy W. Lane A/K/A Wil	lie W. Lane to Pizza Lane, LLC.
3.	(a) <u>X</u>			nsideration paid or to be paid in money
	(a) <u>A</u>	or money's worth was		issuctation paid of to be paid in money
	(b)			en a corporation, a partnership, or other
	(0)	•	er, partner, or owner of the	entity, or is a transfer to a trust or as
	(c)			nformation section of affidavit):
	(c)	exempt from the deed i	recording fee because (see n	morniation section of arridavity.
	principal relation	exemption #14 as descriship exist at the time of	the original sale and was the	of this affidavit.) on of this affidavit, did the agent and purpose of this relationship to purchase
		k Yes or No		
4.	of this affidavit.)):		been checked (See Information section
	(a) <u>X</u>			be paid in money or money's worth in
			lundred Fifty Thousand an	
	(b)		n the fair market value of the	
	(c)			realty as established for property tax
_		purposes which is\$_		
5.				existed on the land, tenement, or realty
				ne transfer. If "YES," the amount of the
_		nce of this lien or encum		 ·
6.		ing fee is computed as fo		
		ne amount listed in item		(\$350,000.00)
		e amount listed in item !		\$0.00
		mount is listed, place zer		(00.50.000.00)
7			and place the result here:	(\$350,000.00)
7.		ng tee due is based on th	ie amount listed on line 6(c) a	above and the deed recording fee due is
8.	\$ 1,295.00	'ada Sastian 12 24 70 I	I state that I am a vasmousible	person who was connected with the
0.	transaction as:	Grantor	state that I am a responsible	e person who was connected with the
9.				furnishes a false or fraudulent affidavit
· .	is quilty of a m	isdemeanor and upon a	conviction must be fined n	of more than one thousand dollars or
		nore than one year, or bo		or more than one thousand donars of
	miprisoned not n	tore than one year, or be	,	/
			16 1	
			1070	1/1/100
			Billy W. Lane A/K/A V	Villie W. Lane
SWORN	N to before me this	S		
9th day	of December, 201	15	minimum,	
7,	Nak	3	MY CON	
1/	/ 4 <i>7</i>	N. C.		
	14 /		NOTAP X	
Notary I	Public for South C	larolina 💈		
My Con	nmission Expires:	Carolina 02/02/2022	AUDILO	Curtis & Croft 2015-251

Curtis & Croft 2015-251

Exhibit A

All that certain piece, parcel or lot of land with the improvements thereon, if any, situate, lying and being in the City and County of Sumter, State of South Carolina, being more particularly shown and delineated on that certain plat by H. S. Willson, RLS, dated September 10, 1986, and recorded in the Office of the Register of Deeds for Sumter County in Plat Book PB86 at page 1520, and being bounded and measuring according to said plat as follows: on the Northwest by lands of Big Jim's Drive In, Inc., and measuring thereon 195.5 feet; on the Northeast by the right of way of Broad Street on which it fronts 49.6 feet; on the Southwest by lands of Willie W. lane and measuring thereon 195.5 feet; and on the Southwest by lands of School District 17 shown on said plat as Willow Drive School and measuring thereon 49.6 feet, be all of said measurements according to said plat and a little more or less. This being the property shown on the Auditors map of Sumter County as Tax Parcel No. 229-10-03-048.

This being the identical property conveyed unto Billy W. Lane by deed of Big Jim's Drive In, Inc., dated September 18, 1986 and recorded in the Office of the Register of Deeds for Sumter County in Book 434 at page 660 on September 25, 1986.

ALSO:

All that certain piece, parcel or lot of land with the improvements thereon, if any, situate, lying and being in the City and County of Sumter, State of South Carolina, said parcel of land being a portion of Parcel 6 on a certain plat of Palmer & Malone, CE's, dated September 29, 1964 and recorded in the Office of the Clerk of Court for Sumter County in Plat Book Z-21 at page 153; said lot of land being bounded on the Northeast by Broad Street of said City and measuring thereon 129 feet, neither more nor less, on the Southeast by Willow Drive as shown on said plat and measuring thereon 200 feet, more or less, on the Southwest by Parcel 5 as shown on said plat, said to be property of Sumter School District #17, and measuring thereon 129 feet, neither more nor less, and on the Northwest by the remainder of said parcel 6 and measuring thereon 200 feet, more or less; the Northwestern boundary line to be parallel to the Southeastern line fronting on Willow Drive; SAVE AND EXCEPT such portion of said lot as may have been conveyed or condemned by the South Carolina State Highway Department for the widening of Broad Street, or such portion as may be contracted for sale to the South Carolina State Highway Department for the widening of Broad Street, as aforesaid; this being a portion of the property conveyed to Big Jim's Drive-In, Inc. by deed of School District #17recorded in the office of the Clerk of Court for Sumter County in Deed Book Y-9 at page 1292. This is the same property shown on plat recorded in said Clerk's Office in Plat Book Z-41 at Page 398. This being the shown on the Auditors map of Sumter County as Tax Parcel No. 229-10-03-045.

This being the identical property conveyed unto Willie W. Lane by deed of Big Jim's Drive-In, Inc., dated September 1, 1978 and recorded in the Office of the Register of Deeds for Sumter County in Book J-10 at page 304 on September 19, 1978.



AGREEMENT/CONTRACT: TO BUY AND SELL REAL ESTATE (GENERAL COMMERCIAL USE)

Buyer(s),	
	("Buyer"), and
Seller(s), Hamid Alami	
	("Seller")
(A) "Party" - defined as either Buyer or Seller, "Parties" defined as both Buyer (B) "Brokers" are licensed South Carolina brokers-in-charge, their associated (C) "Closing Attorney" - is the licensed South Carolina attorney selected by B (D) "Effective Date" - the final date upon which a Party to the negotiation initials and date on this Contract and Delivers Notice to cause this Contract to (E) "Business Day" - a 24 hour period starting at 10 AM (M/Tu/W/Th/Fr) and following the Effective Date. Business Days shall not begin or end on a Satur (F) "Good Funds" - is the transfer of the required amount of United States Do (G) "Time" - all time stated shall be South Carolina local time. Time is of the this Contract stipulating time, deadline, or performance periods.	I real estate licensees, and their subagents. Buyer to coordinate the transaction and Closing. places the final and required signatures and/or to be binding on all Parties. In discounted from 10 AM of the first Business Day rday, Sunday, or Federal legal holiday. Ollars (USD) within any required timeframe.
BUYER SELLER IS A SOUTH CAROLINA RI	EAL ESTATE LICENSEE
2. PURCHASE PRICE: \$ TBD	(USD)
Payable by 🔲 a combination of financing and cash or 🔲 cash. Payment sh	all be good funds.
The sale of Buyer's real property \square is $\boxed{\mathbf{A}}$ is not required for Purchase a attached.	and this contingency terms 🔲 are 🖼 are not
3. PROPERTY: Seller will sell and Buyer will buy for the Purchase Price interests, improvements, landscape, systems, and fixtures if any thereon a agrees to maintain the Property in the same general condition as existed or grounds and any agreed upon repairs or replacements, from the Effective D tear. Buyer is solely responsible for inquiring about lease issues prio Adjustments). Leased items on Property can include fuel tanks, alarm systems, satellite equations.	and further described below ("Property"). Seller in the Effective Date, including any landscaping, that through Closing subject to normal wear and in to signing Contract. Leasing issues: (see
Address 460 Broad St.	Suite/Unit#
City Sumter	
20150 Sumtor	
[] BUYER [] BUYER [] SELLER [] SEL	LER HAVE READ THIS PAGE
	Form 331 PAGE 1 of 9

Phone: Fax:

Lot	Block	Section/Phase	Subdivision	
Other			TMS	
Parties ag	ree that no per	sonal property will transfer	as part of this sale, except described below and/or 🔲 in attachm	nent(s):
Diligence unforesee reservatio affect the regulation and liens of	later of 5 P period set forth n delay throug ns, rights of wa use/value of t s. Seller agrees except as herei	M on or before May 3 n in Sec. 12 ("Closing Da gh no fault of either par ay, restrictive covenants of the Property in a materia s to convey marketable tit n stated; and in ownership or as	stipulated by Buyer. The deed shall be delivered to the Closing A	of the Due ys for an sements, adversely mits, and mbrances attorney's
closing ar	nd relevant doo		o later than 10 AM. Parties agree the Brokers shall have access shall be given copies of the settlement statement prior to Cloerty to Buyer at Closing.	
\$Effective I to be a Cr for Closing as Escrow regulation	Date and Earne edit to Buyer at g by Closing Att v Agent to depo s. Broker does	accompanies this offer and st Money is in the form of Closing or disbursed only torney. Buyer and seller a posit and hold and disburse s not guarantee payment	(USD) Earnest Money is paid as will be paid within Business Decheck as Parties agree in writing or by court order or by Contract or as uthorize United Country Gunter & Associates earnest money according to the terms of this Contract, the law, of a check or checks accepted as earnest money. Parties direct rming receipt and status of earnest money upon a Broker request	required and any
AGENT F PARTIES COMPETI CONTRAC TREASUF ACTIONS COSTS A	HOLDING THE HAVE EXEC ENT JURISDIC CT OR FIVE Y RER. EARNES OCCUR, NON	EARNEST MONEY DE UTED AN AGREEMEN' CTION HAS DIRECTED EARS AFTER CLOSING TO MONEY WILL NOT BE IPREVAILING PARTY ACT FEES. IF INTERPLE OF EARNEST MONEY S	AT: UNDER ALL CIRCUMSTANCES INCLUDING DEFAULT, E POSIT WILL NOT DISBURSE IT TO EITHER PARTY UNTIL I AUTHORIZING THE DISBURSEMENT OR UNTIL A COU A DISBURSEMENT OR AS OTHERWISE AGREED UPON DATE, ESCROW AGENT MAY DISBURSE EARNEST MONEY E DISBURSED UNTIL DETERMINED TO BE GOOD FUNDS. IF GREES TO INDEMNIFY AND PAY ESCROW AGENT'S FEES, ADER OR MEDIATION IS TO BE UTILIZED, PARTIES AGRE HALL BE RELEASED AND/OR PAID TO THE ESCROW AGENT COMPENSATION. ESCROW AGENT ACKNOWLEDGES DUTIL	L BOTH URT OF IN THIS Y TO SC LEGAL COURT E THAT T PRIOR
pre-paid r obtain info closing co broker co preparatio necessary	ecurring items, ormation from ests, title exam, impensation, a in, deed record to deliver mar ontractually req	insurance (mortgage insurance) or pertaining to any own FHA/VA allowable costs, nd the cost of any insping costs, deed stamps/taketable title and payoffs, suired real estate broker contains to the cost of the c	costs include all costs and closing costs resulting from selected figrance, title insurance lender/owner, hazard) discount points, all ters association (aka certificate of assessment), interest, non-infees and expenses of Buyer's attorney, contractually required resector, appraiser, or surveyor. Seller's transaction costs includive/recording costs calculated based on the value of the Property, satisfactions of mortgages/liens and recording, property taxes prosmpensation, and fees and expenses of Seller's attorney. SELLER [] SELLER HAVE READ THIS PAGE	costs to recurring all estate ide deed all costs
	1 DO 1 E		_ OLLLEN ILAVE NEAD IIIIO FAGE	

Buyer will pay Buyer's transaction costs and Seller pay Seller's transaction costs unless otherwise agreed:
Private/public transfer fees and any costs similar to transfer fees (ex. capital contributions, conservancy fees, estoppel fees or otherwise named but similar fees paid to the owners association, etc.) are the Seller's or Buyer's transaction costs.
7. FINANCE : Buyer's obligation under this Contract \square is \square is not contingent upon obtaining financing during the Due Diligence Period.
8. INSPECTION/REINSPECTION RIGHTS: Buyer and qualified/certified inspectors ("Inspectors") can reasonably perform any reasonable ultimately non-destructive examination and make reasonable record of the Property with reasonable Notice to Seller through Closing including investigations of off-site conditions and any issues related to the Property at Buyer Expense ("Inspections"). Buyer and persons they choose may make reasonable visual observations of Property.
Seller will make the Property accessible for Inspection and not unreasonably withhold access, unless otherwise agreed in writing by the Parties. Seller will keep all utilities operational through Closing unless otherwise agreed:
☐ Seller grants Buyer permission to connect utilities, pay for utilities, and hire professionals (electricians plumbers, etc.) to safely connect and operate the utilities during the Inspections
☐ Other ☐ see attached.
Buyer will hold harmless, indemnify, pay damages and attorneys fees to Seller and Brokers for all claims, injuries, and damages arising out of the exercise of these rights. Seller will hold harmless, indemnify, pay damages and attorneys fees to Brokers for all claims, injuries, and damages arising out of the exercise of these rights. Brokers recommend that Parties obtain all inspections as soon as possible. Brokers recommend that Parties and Inspectors use insurance to manage risk.
9. APPRAISED VALUE:
This Contract \square is \square ris not contingent upon the Property being valued at an Appraised Value equal to or greater than the Purchase Price.
10. SURVEY, TITLE EXAMINATION, INSURANCE: Brokers recommend Buyer have Property surveyed, title examined and appropriate insurance (including owner's title) effective at Closing. Seller to cancel existing insurance and Buyer to obtain new insurance policies by Closing unless otherwise agreed upon in writing by Parties. Flood Insurance, if required by Lende or at Buyer's option, shall be assigned to Buyer with permission of carrier and premium prorated to Closing. Buyers are solely responsible to investigate pricing and requirements of insurance for the property prior to signing Contract.
11. SURVIVAL: If any provision herein contained which by its nature or effect is required to be observed, kept, or performed after Closing, it will survive the Closing and remain binding upon for the parties hereto until fully observed, kept or performed.
12. DUE DILIGENCE:
The DUE DILIGENCE PERIOD ends no later than \square earlier \square later of Business Days after the origina Effective Date or on $\underline{-March\ 31st}$ unless the Parties agree in writing to extend the DUE DILIGENCE PERIOD.
[] BUYER [] BUYER [] SELLER [] SELLER HAVE READ THIS PAGE

During the Due Diligence Period, Seller agrees Buyer may choose any of the following: Conduct/obtain inspections Obtain necessary permits Obtain necessary rezoning of the Property Determine availability of utilities to the Property Obtain financing Conduct a survey of the Property Conduct an environmental study of the Property Conduct a soil analysis of the Property Terminate Contract by delivering written notice to the Seller
TERMINATION: During the Due Diligence Period, Buyer may unilaterally terminate this Contract by Delivering to the Seller Notice of Termination If Seller receives the Delivered Notice of Termination during the Due Diligence Period, any remaining Earnest Money shall be returned to the Buyer. Should Buyer not Deliver Notice of Termination to Seller prior to the end of the Due Diligence Period Buyer agrees to purchase and Seller agrees to sell the Property in accordance with Contract.
SHOULD BUYER FAIL TO TERMINATE THE CONTRACT: The Buyer agrees to buy and Seller agrees to sell the Property AS IS. Parties agree "As Is" means Buyer buys the Property for the Purchase Price while Seller maintain the Property from the Effective Date through Closing subject to normal wear without repair or replacement and sell the Property for the Purchase Price unless otherwise agreed upon in writing by the Parties in this Contract.
13. FIRE OR CASUALTY OR INJURY: In case the Property is damaged wholly or partially by fire or other casualty prior to Closing, Either Party will have the right for 10 Business Days after Notice of damage to Deliver Notice of Termination to the other party. If both Parties agree to proceed according to the Contract, Seller is to be responsible to (1) repair all damage, (2) remit to Buyer an amount for repairs, or (3) assign to Buyer the right to all proceeds of insurance and remit any deductible amount applicable to such casualty. If Buyer or Inspections caused the damage, Buyer is responsible for indemnifying an paying Seller for damages. Brokers and Parties should ensure that they are protected by appropriate risk management strategies such as insurance.
14. PERMITS AND LICENSES: This Contract \square is \square is not contingent upon Buyer's ability to acquire all require licenses and permits from the appropriate authorities for Buyer's intended use.
15. REZONING: This Contract ☐ is ☑ is not contingent upon the Property being rezoned.
16. WELL, SEPTIC, WATER LINE, SEWER AVAILABILITY: This Contract \square is \square is not contingent upon Buyer's ability to obtain from the South Carolina Department of Health and Environmental Control or other appropriate authorities are required permits for water and sewer service to the Proeprty suitable for the Buyer's intended use.
17. CONDITION OF PROPERTY: Seller shall not remove any timber, vegetation, dirt, minerals, or otherwise affect the condition of the property from the Effective Date through Closing. All timber, vegetation, dirt, minerals, or similar shall remain as part of the Property and be conveyed to the Buyer at Closing. The Seller shall not bring any trash, refuse, debris, dirt, fill medical wastes, hazardous wastes, or other materials onto the Property. Seller shall Deliver Notice of any legal action of condemnation action to the Buyer as soon as possible. If Seller Delivers such Notice, Buyer may unilaterally terminate this Contract by Delivering to the Seller a Notice of Termination. If Seller receives this Delivered Notice of Termination at an time, remaining Earnest Money shall be returned to the Buyer. Should Buyer not Deliver this Notice of Termination, Buyer agrees to purchase and Seller agrees to sell the Property in accordance with Contract.
[] BUYER [] SELLER [] SELLER HAVE READ THIS PAGE

18. SC RESIDENTIAL PROPERTY CONDITION DISCLOSURE STATEMENT ("CDS") [check one]: Buyer and Seller agree that Seller has Delivered prior to this Contract, a CDS to Buyer, as required by SC Code of Laws Section 27-50-10 et seq. If after delivery, Seller discovers a CDS material inaccuracy or the CDS becomes materially inaccurate due to an occurrence or circumstance; the Seller shall promptly correct this inaccuracy by delivering a corrected CDS to the Buyer or making reasonable repairs prior to Closing. Buyer understands the CDS does not replace Inspections Buyer understands and agrees the CDS contains only statements made by the Seller. Parties agree the Brokers are no responsible nor liable for any information in the CDS and the Brokers have met requirements of SC Code 27-50-70.
Buyer and Seller agree that Seller will NOT complete nor provide a CDS to Buyer in accordance with SC Code of Law, as amended, Section 27-50-30, Paragraph (13).
19. LEAD BASED PAINT/LEAD HAZARDS: If Property was built or contains items created prior to 1978, it may contain lead based hazards and Parties agree to sign "Disclosure of Information of Lead Based Paint and/or Lead Hazards" forms and give copies to Brokers.
20. MEGAN'S LAW: Parties agree that Brokers are not responsible for obtaining or disclosing information in the SC Sex Offender Registry and no course of action may be brought against any Brokers for failure to obtain or disclose sex offende or criminal information. Buyer and Seller agree that they have sole responsibility to obtain their own sex offender, death clandestine laboratory, and crime information from appropriate law enforcement officials or information sources.
21. TRUST ACCOUNT INTEREST/CHARITABLE CONTRIBUTION: According to the rules and regulations of the South Carolina Real Estate Commission and the Code of Laws of South Carolina, as amended, any interest earned on Buyer's earnest money deposit would belong to Buyer until the closing of the transaction referenced in this Contract. It is understood that Broker may may not place deposited earnest monies into an interest bearing trust account.
22. SC INCOME TAX ON NON-RESIDENT GAIN AND COMPLIANCE AND USA FEDERAL INCOME TAX: Seller and Buyer will comply with the provisions of the SC Code 12-8-580 (as amended) regarding state income tax withholding requirements if the Seller is not a resident or has not filed SC state income tax returns. Seller and Buyer will comply with United States of America federal income tax laws. Seller and Buyer should discuss tax laws and minimization actions with their qualified tax advisor. Parties will comply with all local, state, federal laws, and any rules.
23. ROLLBACK TAXES (IF ANY): The Parties agree that the Seller or Buyer shall pay any rollback taxes wher rollback taxes are determined and billed.
24. ENTIRE AND BINDING AGREEMENT (MERGER CLAUSE): Parties agree that this Contract expresses the entire agreement between the parties, that there is no other agreement, oral/otherwise, modifying the terms and this Contract is binding on Parties and principals, heirs, personal representatives, successors, and assigns. Illegal provisions are severable.
25. ADJUSTMENTS: Buyer and Seller agree to settle or prorate, annually or as appropriate; as of Closing Date: (A) utilities and waste fees issued after Closing which include service for time Property was owned/occupied by Seller (B) real estate taxes and owner association fees/assessments for the calendar year of Closing (C) any rents, deposits, fees associated with leasing (D) insurance, EMS service, fuel/consumables, and assessments. Closing Attorney shall make tax proration based on the available tax information deemed reliable by the Closing Attorney. Should the tax or tax estimate or proration late become inaccurate or change, Buyer and Seller shall make any financial adjustments between themselves once accurate tax information is available. This section survives Closing. Buyer is solely responsible for minimizing the Buyer's taxes and obtaining tax minimization procedural information including related legal counsel and financial counsel.
[] BUYER [] BUYER [] SELLER [] SELLER HAVE READ THIS PAGE

26. DEFAULT:

- (A) If Seller defaults in the performance of any of the Seller's obligations under this Contract ("Default"), Buyer may:
 - (i) Deliver Notice of Default to Seller and terminate Contract and
 - (ii) Pursue any remedies available to Buyer at law or equity and
 - (iii) Recover attorneys' fees and all other direct costs of litigation if Buyer prevails in any action against Seller.
- (B) If Buyer defaults in the performance of any of the Buyer's obligations under this Contract ("Default"), Seller may:
 - (i) Deliver Notice of Default to Buyer and terminate Contract and
 - (ii) Pursue any remedies available to Seller at law or equity and
 - (iii) Recover attorneys' fees and all other direct costs of litigation if Seller prevails in any action against Buyer.
- (C) If either/both Parties default, Parties agree to sign an escrow deposit disbursement agreement or release agreement.
- (D) Parties may agree in writing to allow a Cure Period for a default. If within the Cure Period, either Party cures the Default and Delivers Notice, Parties shall proceed under the Contract.
- 27. MEDIATION CLAUSE. Mediation is an alternative dispute resolution system and may help avoid potentially expensive and lengthy litigation. The mediation participants voluntarily decide their settlement with the mediator facilitating their decisions and documentation of the settlement. Mediation is not binding arbitration. The mediator does not decide the outcome. The mediation participants make their own decisions include reaching or not reaching a settlement. Any dispute, claim, breach, or services issues relating to this Contract shall be submitted to mediation in accordance with the Procedures of the Dispute Resolution System of the NATIONAL ASSOCIATION OF REALTORS® (info@SCREALTORS.org 1-800-233-6381). Disputes include representations made by any Party, Broker, person or entity in connection with the sale, purchase, financing, condition or any other aspect of the Property, including without limitation allegations of concealment, misrepresentation, negligence or fraud. Any agreement signed by the Parties pursuant to mediation is binding. This mediation clause shall survive the Closing Date. The following matters are excluded from mediation herein: (a) judicial or non-judicial foreclosure or other action or proceeding to enforce a deed of trust, mortgage, or land contract; (b) an unlawful detainer action; (c) the filing or enforcement of a mechanic's lien; (d) any matter which is within the jurisdiction of a probate court; (e) the filing of a interpleader action to resolve earnest money disputes. The filing of a judicial action to enable the recording of a notice of pending action, for order of attachment, receivership, injunction, or other provisional remedies, shall not constitute a waiver of the right to mediate under this provision, nor shall it constitute a breach of the duty to mediate.
- **28. NON-RELIANCE CLAUSE (NOT A MERGER CLAUSE NOR EXTENSION OF A MERGER CLAUSE):** Parties execute this Contract freely and voluntarily without reliance upon any statements, representations, inducements, promises, or agreements by Brokers or Parties except as expressly stipulated or set forth in this Contract. If not contained herein, such statements, representations, inducements, promises, or agreements shall be of no force or effect. Parties acknowledge that Brokers are being retained solely as licensed real estate agents and not as any attorney, tax/financial advisor, appraiser, surveyor, engineer, mold or air quality expert, home inspector, or other professional service provider.
- 29. BROKER DISCLAIMER: Parties acknowledge that Brokers give no warranties or representations of any kind, expressed or implied as to: (1) condition of the Property, including but not limited to termites, radon, mold, asbestos, moisture, environmental issues, water, waste, air quality, HVAC, utilities, plumbing, electrical or structure, etc. (2) condition of the Property, survey or legal matters, square footage (3) off site conditions; (4) schools (5) title including but not limited to easements, encroachments, projections, encumbrances, restrictions, covenants, setbacks, and the like (6) fitness for a particular purpose of the Property or the improvements (7) zoning ordinances and restrictions (8) projected income, value, marketability, taxes, insurance, or other possible benefits to Buyer. Parties consent that their Brokers may communicate with them via any means; and use or disclose information not made confidential by written instruction of Parties.
- **31. BROKERS COMPENSATION:** Parties direct Closing Attorney to use settlement funds to collect and disburse Brokers Compensation to Brokers in accordance with agreements and document compensation on the settlement statement. If a Party disputes Brokers Compensation, that Party agrees to retain a SC law firm to escrow only the disputed amount of Brokerage Compensation until the dispute is resolved by a written agreement signed by that Party and the Affected Broker, arbitration award, or court order. Party requesting the escrow shall pay all costs for escrow. If the dispute is not resolved

] BUYER [] BUYFR [lsfilfr [SELLER HAVE READ THIS PAGE

within 180 days of Closing, the escrow shall be disbursed to the Broker. Parties agree that Brokers are third party beneficiaries to this Contract and have standing to seek remedies at law and equity. Parties represent that their only enforceable agency agreements are with the Brokers disclosed in this Contract. 32. BROKER LIABILITY LIMITATION: Parties agree Brokers provided Parties with benefits, services, assistance, and value in bringing about this Contract. In consideration and recognition of the risks, rewards, compensation and benefits arising from this transaction to Brokers, Parties each agree that they shall pay Brokers' attorneys fees and that Brokers, shall not be liable to either Party or both, either jointly, severally or individually, in an amount exceeding that Broker's Compensation by reason of any act or omission, including negligence, misrepresentation, errors and omissions, or breach of undertaking, except for intentional or willful acts. This limitation shall apply regardless of the cause of action or legal theory asserted against either Broker, unless the claim is for an intentional or willful act. This limitation of liability shall apply to all claims, losses, costs, damages or claimed expenses of any nature from any cause(s), except intentional or willful acts, so that the total liability of either Broker shall not exceed the amount set forth herein. Parties will indemnify and hold harmless and pay attorneys fees for Brokers from beach of contract, any negligent or intentional acts or omissions by any Parties, Inspectors, Professionals, Service Providers, Contractors, etc. including any introduced or recommended by Brokers. Parties each agree that there is valid and sufficient consideration for this limitation of liability and that Brokers are the intended third-party beneficiaries of this provision. 33. ATTACHMENTS, OTHER CONTINGENCIES, TERMS, AND/OR STIPULATIONS: There may be attachments to this Contract. The most recent changes, amendments, attachments, contingencies, stipulations, addendum, additions, exhibits, or writings, agreed to by the Parties; is evidence of the Parties' intent and agreement and shall control any Contract language conflicts. (Land issues may include: restrictions and easements that may affect desired use, drainage issues, hazardous wastes, environmental issues, water rights, availability of water, sewer or septic waste water issues, soil tests, wetlands surveys and studies, subordination, lot releases, and other issues.) If any documents are attached as addenda, amendments, attachments, or exhibits considered part of this Agreement, they are further identified or described here: 34. NOTICE AND DELIVERY: Notice is any unilateral communication (offers, counteroffers, acceptance, termination, unilateral requests for better terms, and associated addenda/amendments) from one Party to the other. Notice to/from a Broker representing a Party is deemed Notice to/from the Party. All Notice, consents, approvals, counterparts, and similar actions required under Contract must be in paper or electronic writing and will be effective as of delivery to the Notice address/email/fax written below and awareness of receipt by Broker ("Delivered") unless Parties agree otherwise in writing. 35. PARTIES ARE SOLELY RESPONSIBLE FOR OBTAINING LEGAL ADVICE PRIOR TO SIGNING THIS CONTRACT AND DURING THE TRANSACTION. REAL ESTATE LICENSEES RECOMMEND OBTAINING LEGAL COUNSEL. Parties acknowledge receiving, reading, reviewing, and understanding: this Contract, the South Carolina Disclosure of Real Estate Brokerage Relationships, any agency agreements, and copies of these documents. Parties acknowledge having time and opportunity to review all documents and receive legal counsel from their attorneys

prior to signing Contract.

IN WITNESS WHEREOF, this Contract has If signee is not a Party, appropriate legal doc		ate Authorization etc.) are 🗍 attached or
to be Delivered within Business		ate / tathenzation, etc.) are by attached or
Parties shall initial and date all changes in	n this Contract and initial all page	s.
BUYER:	Date:	Time:
BUYER:	Date:	Time:
	Date:	Time:
	Date:	Time:
NOTICE ADDRESS/EMAIL/FAX:		
SELLER:	Date:	Time:
SELLER:	Date:	
	Date:	Time:
	Date:	Time:
NOTICE ADDRESS/EMAIL/FAX:		
REALTOR® is the registered collective membership mark whi REALTORS® and who subscribe to its strict professional Code and expressly prohibits the display, distribution, duplication, tr "South Carolina Association of REALTORS®" in connection wit the legal adequacy of this form or the information added for a sform meets your legal need.	e of Ethics. The South Carolina Association of REA ansmission, alteration, or reproduction of any part h any written or electronic format without the prior w	ALTORS® (SCR) owns copyright to the content of this form of SCR copyright content as well as the use of the name ritten consent of SCR. SCR makes no representation as to nsult a SC attorney prior to signing to ensure the completed
[] BUYER [] BUYER	[] SELLER [] SELLER	HAVE READ THIS PAGE

TRANSACTIONAL INFORMATION:			
ESCROW AGENT ACKNOWLEDGEMENT SIGNATURE:			
ESCROW AGENT NAME (BROKER IN CHARGE/OTHER):			
DESCRIBE ESCROW AGENCY (BROKERAGE/LAW FIRM/0	OTHER):		
ESCROW AGENT CONTACT INFO:			
LICENSEE: Matt Gallimore	_SC LICENSE #	139344	_ EXPIRES
BROKER IN CHARGE:Lanny Gunter	SC LICENSE #	88175	_ EXPIRES
BROKERAGE COMPANY NAME:	Gunter & Associa	tes Realty	
INVOLVED AS: BUYER AGENT SELLER SUBAGEN CUSTOMER REPRESENTATIVE TRANSACTION BR	NT 🔲 DUAL AGEN ROKERAGE	T 🔲 BUYE	ER DESIGNATED AGENT*
MEMBERS OF	ASS	SOCIATION	BOARD OF REALTORS®
NOTICE ADDRESS:S	outh Carolina Office	9	
NOTICE EMAIL/FAX:			
MOBILE PHONE: OFFICE PHONE:	803-549-5322		
OTHER:			
LICENSEE:			
BROKER IN CHARGE:	SC LICENSE #		_ EXPIRES
BROKERAGE COMPANY NAME:			
INVOLVED AS: SELLER AGENT SELLER SUBAGER CUSTOMER REPRESENTATIVE TRANSACTION BR	NT 🔲 DUAL AGEN ROKERAGE	T 🔲 SELLE	ER DESIGNATED AGENT*
MEMBERS OF	ASS	SOCIATION	/BOARD OF REALTORS®
NOTICE ADDRESS:			
NOTICE EMAIL/FAX:			
MOBILE PHONE: OFFICE PHONE:	:		
OTHER:			
*DESIGNATED AGENCY - THE BROKER-IN-CHARGE DESIGNATED AGENTS			NSEES, EXCEPT THE
[] BUYER [] BUYER [] SELLI	ER [] SELLEF	R HAVE RE	AD THIS PAGE