ΑZ APN: 101-49-020

Pool

No

Last Sold 5/4/2022 Last Sale Price

\$51,900

TRIUMPH PROPERTY LLC 11011 N 92ND ST SUITE 2157

SCOTTSDALE, Arizona 85260

119.62 Acres / 5210447 Sqft

Year Built SqFt Class Added Attached None Added Detached None

Subdivision - -City Zone -

[PAD] Planned Area 100% Improved Lots Single Story Avg Sqft **Development Zoning** 

With Pool Multiple Story Avg Lot **Districts** 

Owner

Mailing

Year Built

### Tax Assessment

	2018 Final	2019 Final	2020 Final	2021 Final	2022 Final	2023 Final	2024 Prelim	2025 Prelim
FCV Improved	\$0	\$0	\$0	\$0	\$0	\$0	\$0	\$0
FCV Land	\$13,167	\$19,970	\$19,970	\$19,970	\$19,970	\$19,970	\$59,303	\$59,303
FCV Total	\$13,167	\$19,970	\$19,970	\$19,970	\$19,970	\$19,970	\$59,303	\$59,303
YoY Change %	0%	52%	0%	0%	0%	0%	197%	0%
Assessed FCV	\$0	\$0	\$2,996	\$2,996	\$2,996	\$2,996	\$8,895	\$8,895
LPV Total	\$13,167	\$13,825	\$14,517	\$15,242	\$16,004	\$16,804	\$17,644	\$18,526
State Aid	\$0	\$0	\$0	\$0	\$0	\$0	\$0	\$0
Tax Amount	\$233	\$230	\$239	\$248	\$245	\$256	\$0	\$0

## **Deed History**

Sale Date	Buyer	Seller	Sales Price	Down	Mortgage Deed	Financing	Transaction	Doc#
5/4/2022	Triumph Property Llc	John Thies	\$51,900	\$51,900	\$0 Warranty	All Cash	-	0000011234

# Flood Zone

Map Number 04003C2830F Map Date 8/28/2008 Panel 2830F FEMA Zone X

(Zone SubType: AREA OF MINIMAL FLOOD HAZARD); Zone Description: Areas outside the one-percent annual chance floodplain, areas of 1% annual chance sheet flow flooding where average depths are less than 1 foot, areas of 1% annual chance stream flooding where the contributing drainage area is less than 1 square mile, or areas protected from the 1% annual chance flood by levees. No Base Flood Elevations or depths are shown within this zone. Insurance purchase is not required in these zones.

#### **Additional Information**

1 dioci	101 47 020
County	Cochise
MCR Number	-
Municipality	Cochise - COUNTY
Section / Township / Range	05 / 24 / 25
Lot / Block / Tract	25/24/0
Census Tract / Block	001100 / 2023
Tay Area	200

Tax Area

Latitude, Longitude 31.3708285145336, -109.828188424374 **Property Type** (0004) VAC UNDETERMIN RURAL NON-SUBDIV

101-49-020


(02-0R) AG/VAC LAND/NON-PROF, REAL PROP & IMPS Legal Class

School District(S) **Bisbee Unified District** 

SENW E2SW SEC 5-24-25 119.70AC Legal Description (Abbrev)









The data within this report is compiled by The Information Market from public and private sources. If desired, the accuracy of the data contained herein can be independently verified by the recipient of this report with the applicable county or municipality.

AZ APN: 101-49-006-S

Pool

No

Owner

Last Sold 5/4/2022 Last Sale Price \$51,900

Mailing

TRIUMPH PROPERTY LLC 11011 N 92ND ST SUITE 2157 SCOTTSDALE, Arizona 85260

25.59 Acres / 1114500 Sqft

Year Built SqFt Class Added Attached None Added Detached None

Subdivision - -

Improved Lots Single Story Avg Sqft Multiple Story With Pool Avg Lot

Year Built

### Tax Assessment

	2018 Final	2019 Final	2020 Final	2021 Final	2022 Final	2023 Final	2024 Prelim	2025 Prelim
FCV Improved	\$0	\$0	\$0	\$0	\$0	\$0	\$0	\$0
FCV Land	\$4,203	\$7,641	\$7,641	\$7,641	\$7,641	\$7,641	\$18,797	\$18,797
FCV Total	\$4,203	\$7,641	\$7,641	\$7,641	\$7,641	\$7,641	\$18,797	\$18,797
YoY Change %	0%	82%	0%	0%	0%	0%	146%	0%
Assessed FCV	\$0	\$0	\$1,146	\$1,146	\$1,146	\$1,146	\$2,820	\$2,820
LPV Total	\$4,203	\$4,413	\$4,634	\$4,866	\$5,109	\$5,364	\$5,632	\$5,914
State Aid	\$0	\$0	\$0	\$0	\$0	\$0	\$0	\$0
Tax Amount	\$74	\$73	\$76	\$79	\$78	\$82	\$0	\$0

## **Deed History**

Sale Date	Buyer	Seller	Sales Price	Down	Mortgage	Deed	Financing	Transaction	Doc#
5/4/2022	Triumph Property Llc	John Thies	\$51,900	\$51,900	\$0	Warranty	All Cash	_	0000011234
4/20/2004	John Thies	Knight Family Trust	\$7,500	\$0	\$0	Warranty	-	-	0000012199

# Flood Zone

Map Number 04003C2830F Map Date 8/28/2008 Panel 2830F FEMA Zone Χ

(Zone SubType: AREA OF MINIMAL FLOOD HAZARD); Zone Description: Areas outside the one-percent annual chance floodplain, areas of 1% annual chance sheet flow flooding where average depths are less than 1 foot, areas of 1% annual chance stream flooding where the contributing drainage area is less than 1 square mile, or areas protected from the 1% annual chance flood by levees. No Base Flood Elevations or depths are shown within this zone. Insurance purchase is not required in these zones.

## **Additional Information**

County	Cochise
MCR Number	_
Municipality	Cochise - COUNTY
Section / Township / Range	05 / 24 / 25
Lot / Block / Tract	7/-/0
Census Tract / Block	001100 / 2023
Tax Area	200
Latitude Longitude	31 3708349898653 -109 824716602566

Latitude, Longitude 31.3708349898653, -109.824716602566 Property Type (0004) VAC UNDETERMIN RURAL NON-SUBDIV

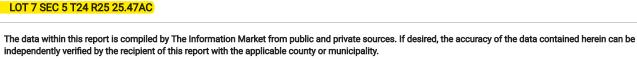
101-49-006-S

Legal Class (02-0R) AG/VAC LAND/NON-PROF, REAL PROP & IMPS

**Bisbee Unified District** School District(S)

Legal Description (Abbrev)





Google

ΑZ APN: 101-49-006-W

Pool

No

Owner

Last Sold 5/4/2022 Last Sale Price \$51,900

> TRIUMPH PROPERTY LLC 11011 N 92ND ST SUITE 2157

SCOTTSDALE, Arizona 85260

27.68 Acres / 1205741 Sqft

Year Built SqFt Class Added Attached None Added Detached None

Mailing

### Subdivision - -

Improved Lots Single Story Avg Sqft With Pool Multiple Story Avg Lot

Year Built

#### Tax Assessment

	2018 Final	2019 Final	2020 Final	2021 Final	2022 Final	2023 Final	2024 Prelim	2025 Prelim
FCV Improved	\$0	\$0	\$0	\$0	\$0	\$0	\$0	\$0
FCV Land	\$3,693	\$8,394	\$8,394	\$8,394	\$8,394	\$8,394	\$20,034	\$20,034
FCV Total	\$3,693	\$8,394	\$8,394	\$8,394	\$8,394	\$8,394	\$20,034	\$20,034
YoY Change %	0%	127%	0%	0%	0%	0%	139%	0%
Assessed FCV	\$0	\$0	\$1,259	\$1,259	\$1,259	\$1,259	\$3,005	\$3,005
LPV Total	\$3,693	\$3,878	\$4,072	\$4,275	\$4,489	\$4,713	\$4,949	\$5,196
State Aid	\$0	\$0	\$0	\$0	\$0	\$0	\$0	\$0
Tax Amount	\$65	\$64	\$67	\$70	\$69	<b>\$72</b>	\$0	\$0

## **Deed History**

Sale Date	Buyer	Seller	Sales Price	Down	Mortgage	Deed	Financing	Transaction	Doc#
5/4/2022	Triumph Property Llc	John Thies	\$51,900	\$51,900	\$0	Warranty	All Cash	_	0000011234
4/20/2004	John Thies	Knight Family Trust	\$7,500	\$0	\$0	Warranty	-	-	0000012199

#### Flood Zone

Map Number 04003C2830F Map Date 8/28/2008 2830F Panel FEMA Zone X

(Zone SubType: AREA OF MINIMAL FLOOD HAZARD); Zone Description: Areas outside the one-percent annual chance floodplain, areas of 1% annual chance sheet flow flooding where average depths are less than 1 foot, areas of 1% annual chance stream flooding where the contributing drainage area is less than 1 square mile, or areas protected from the 1% annual chance flood by levees. No Base Flood Elevations or depths are shown within this zone. Insurance purchase is not required in these zones.

#### **Additional Information**

Parcel	101-49-006-W
County	Cochise
MCR Number	-

Municipality Cochise - COUNTY

Section / Township / -/-/-Range

Lot / Block / Tract

5/-/0 Census Tract / Block 001100 / 2023

Tax Area 200


Latitude, Longitude 31.3747386182647, -109.824346734738 (0004) VAC UNDETERMIN RURAL NON-SUBDIV **Property Type** 

Legal Class School District(S)

Legal Description (Abbrev) LOT 5 SEC 5 24 25 27.98AC











The data within this report is compiled by The Information Market from public and private sources. If desired, the accuracy of the data contained herein can be independently verified by the recipient of this report with the applicable county or municipality.

Google