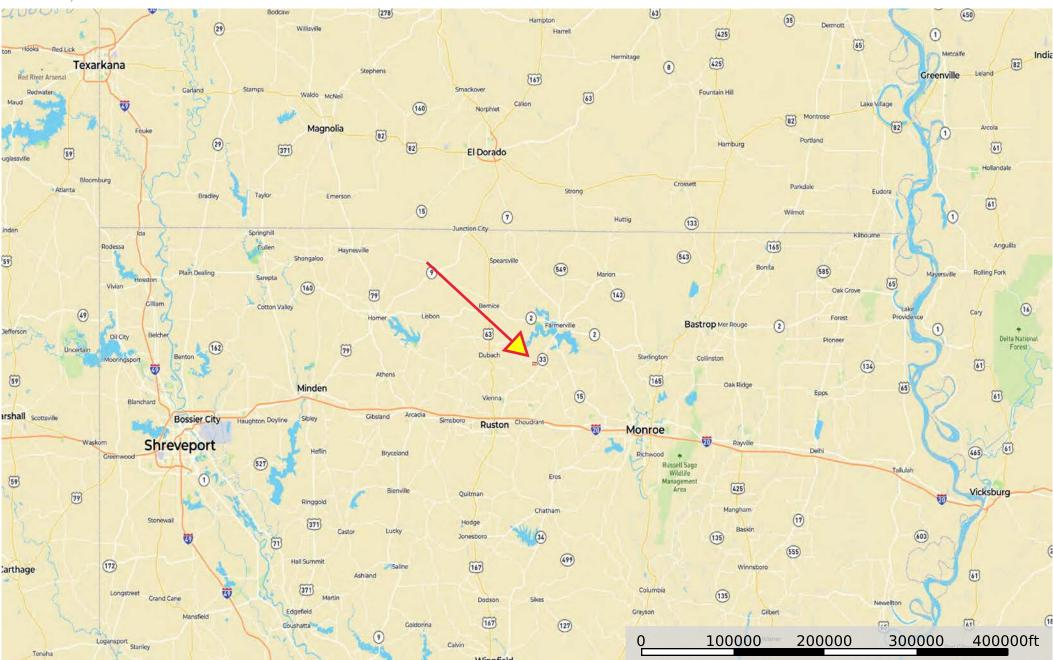
Louisiana, 166 AC +/-





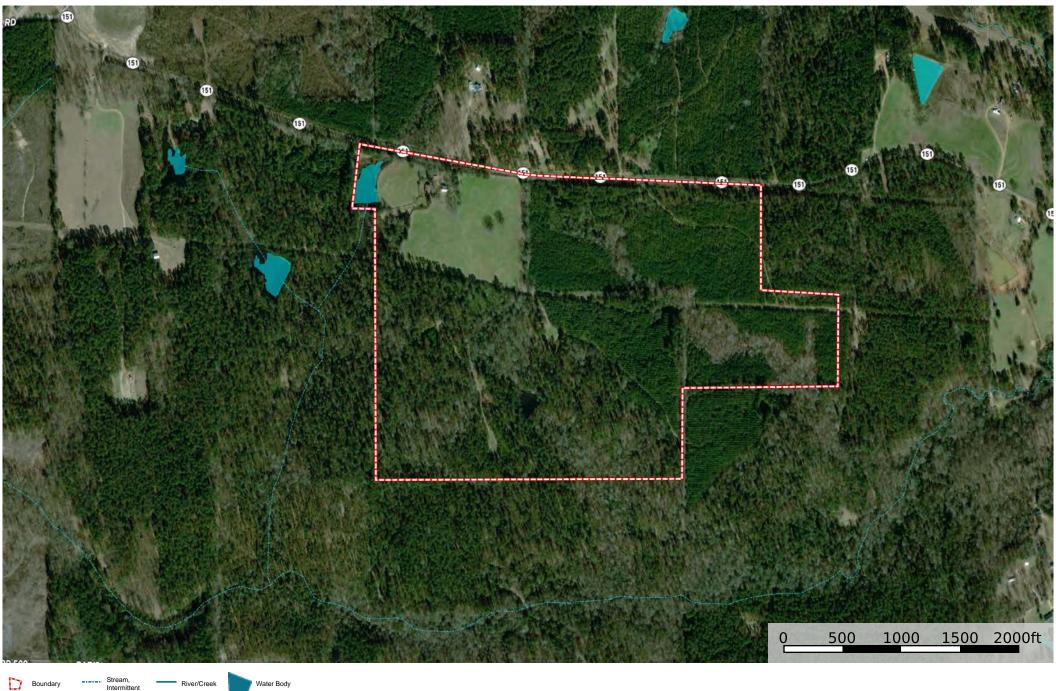


4124 Highway 24 West, McComb, MS 39648

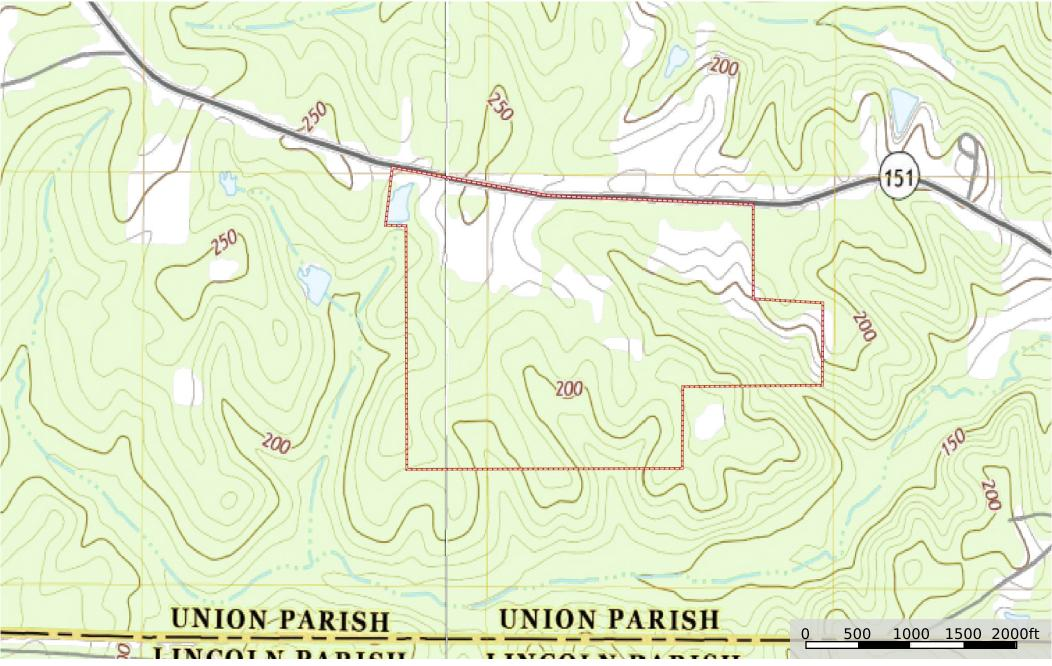




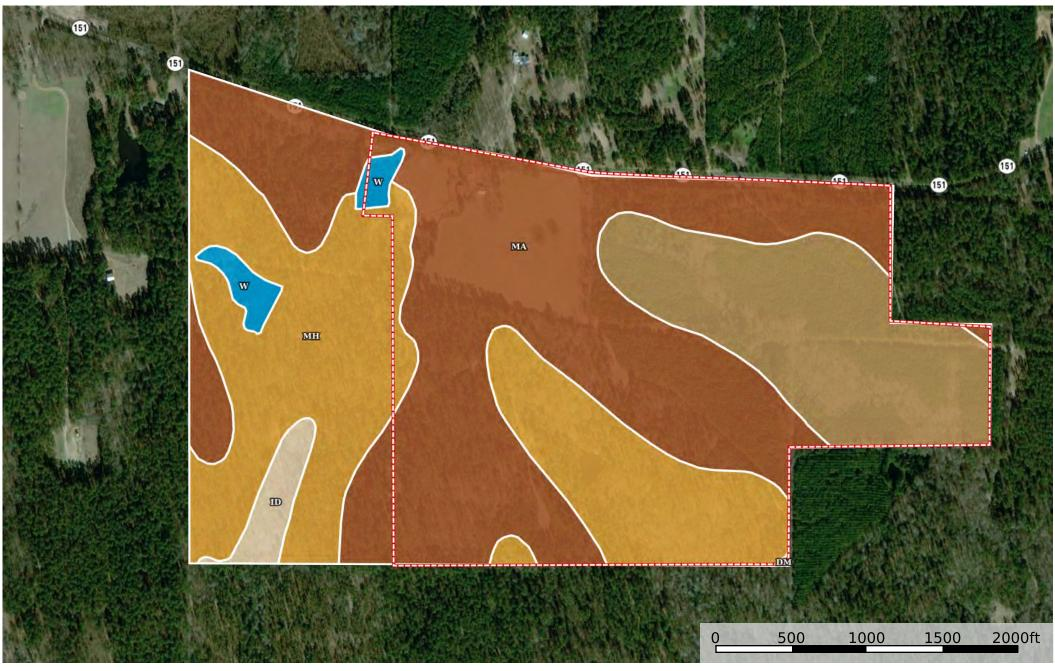














| Boundary 245.78 ac

SOIL CODE	SOIL DESCRIPTION	ACRES	%	СРІ	NCCPI	CAP
Ма	Mahan fine sandy loam, 1 to 5 percent slopes	114.9 9	46.79	0	74	3e
МН	Mahan fine sandy loam, 5 to 12 percent slopes	78.58	31.97	0	73	6e
DM	Darley gravelly fine sandy loam, 5 to 12 percent slopes	43.62	17.75	0	51	6e
ID	luka-Dela complex, 0 to 1 percent slopes, frequently flooded	4.67	1.9	0	65	2w
W	Water	3.92	1.59	0	-	8
TOTALS		245.7 8(*)	100%	ı	68.25	4.55

(*) Total acres may differ in the second decimal compared to the sum of each acreage soil. This is due to a round error because we only show the acres of each soil with two decimal.

