
## 200.38 +/- Acre CRP Tract in Hockley County Hockley County, Texas, 200.38 AC +/-





Boundary



### 200.38 +/- Acre CRP Tract in Hockley County Hockley County, Texas, 200.38 AC +/-





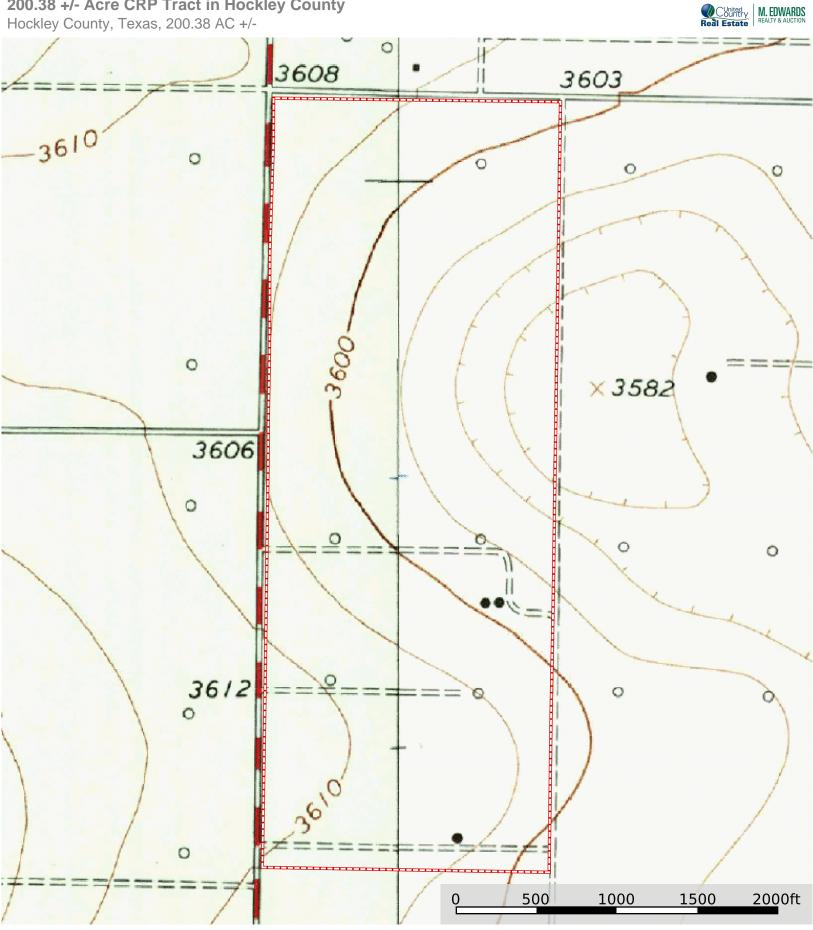
Boundary

212 Main Street, Sudan, TX 79371



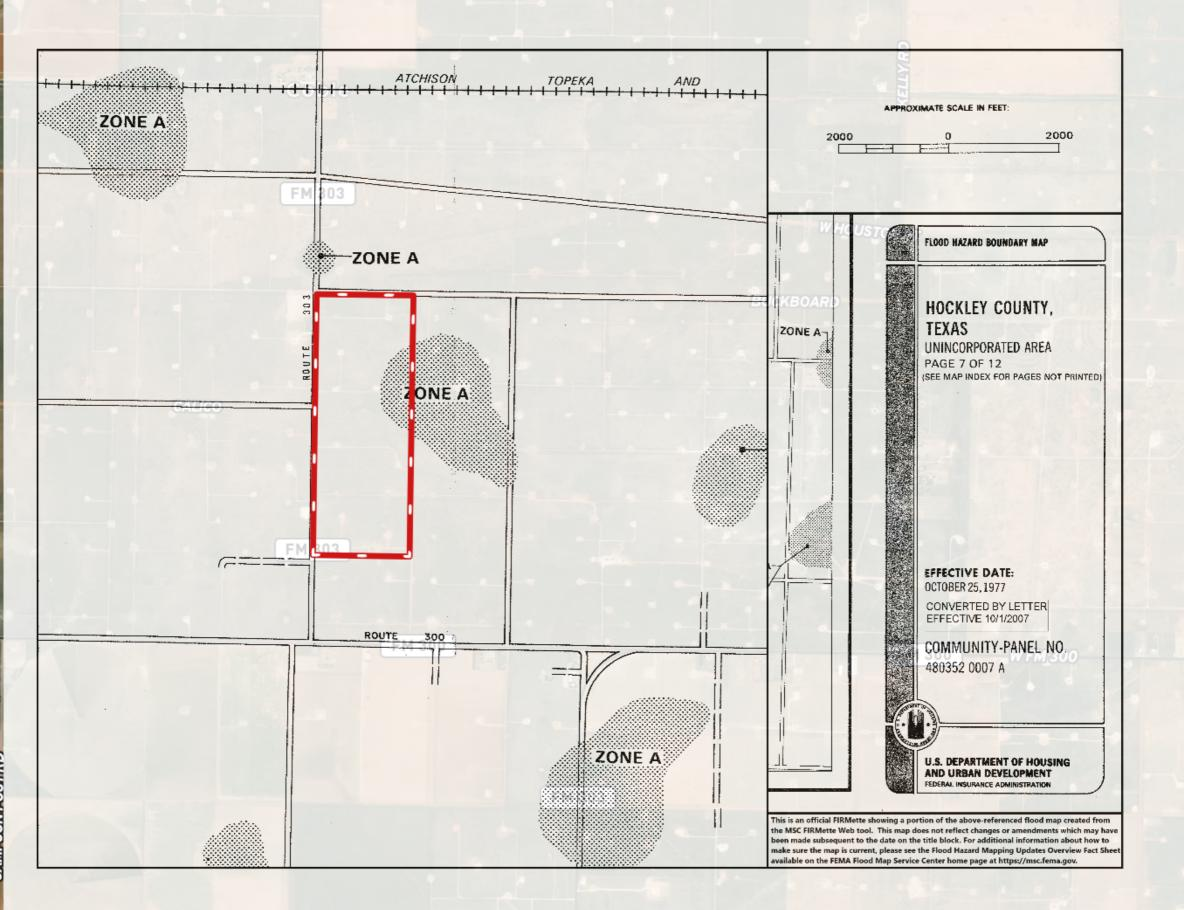
The information contained herein was obtained from sources deemed to be reliable. Land id<sup>TM</sup> Services makes no warranties or guarantees as to the completeness or accuracy thereof.

200.38 +/- Acre CRP Tract in Hockley County Hockley County, Texas, 200.38 AC +/-

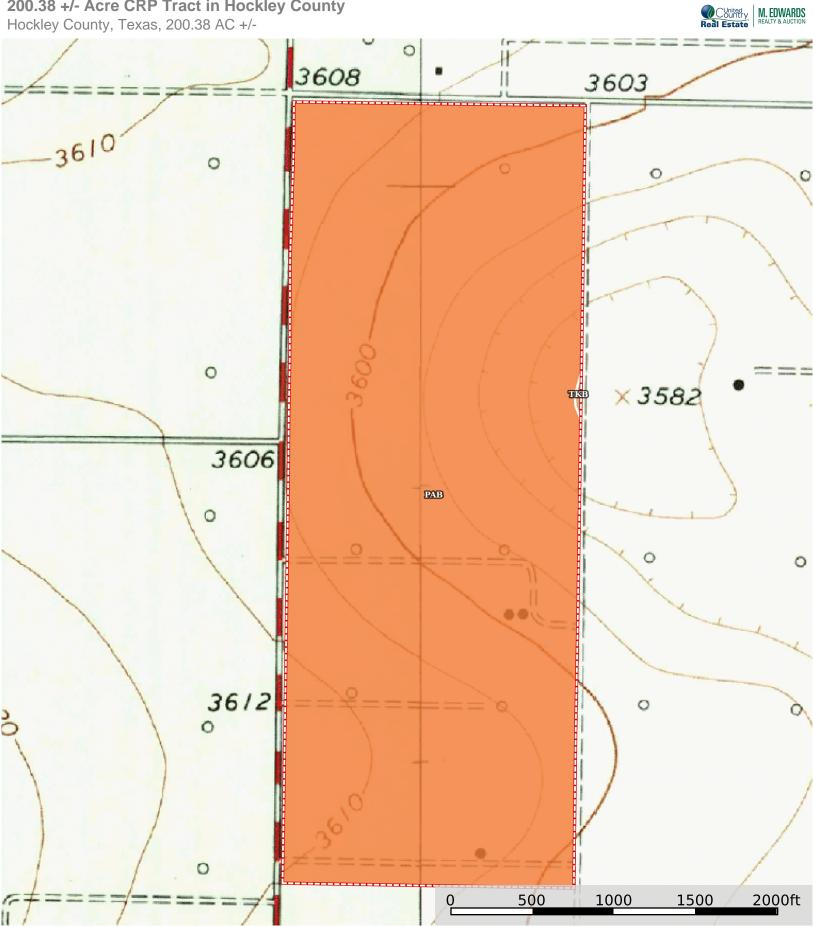


Boundary





200.38 +/- Acre CRP Tract in Hockley County Hockley County, Texas, 200.38 AC +/-



Boundary



#### | CRP Tracts 197.05 ac

SOIL CODE	SOIL DESCRIPTION	ACRES	%	CPI	NCCPI	CAP
PAB	Patricia and Amarillo loamy fine sands, 0 to 3 percent slopes	196.9	99.93	0	45	4e
TkB	Tokio loamy fine sand, 0 to 3 percent slopes	0.15	0.08	0	31	4e
TOTALS		197.0 5(*)	100%	-	44.99	4.0

(\*) Total acres may differ in the second decimal compared to the sum of each acreage soil. This is due to a round error because we only show the acres of each soil with two decimal.

# **Capability Legend**

Increased Limitations and Hazards

Decreased Adaptability and Freedom of Choice Users

Land, Capability									
	1	2	3	4	5	6	7	8	
'Wild Life'	٠	•	٠	٠	٠	٠	•	٠	
Forestry	٠	٠	٠	٠	٠	٠	٠		
Limited	٠	•	٠	٠	٠	٠	•		
Moderate	٠	٠	٠	٠	٠	٠			
Intense	٠	•	•	٠	٠				
Limited	٠	٠	٠	٠					
Moderate	٠	٠	•						
Intense	٠	٠							
Very Intense	٠								

## **Grazing** Cultivation

- (c) climatic limitations (e) susceptibility to erosion
- (s) soil limitations within the rooting zone (w) excess of water