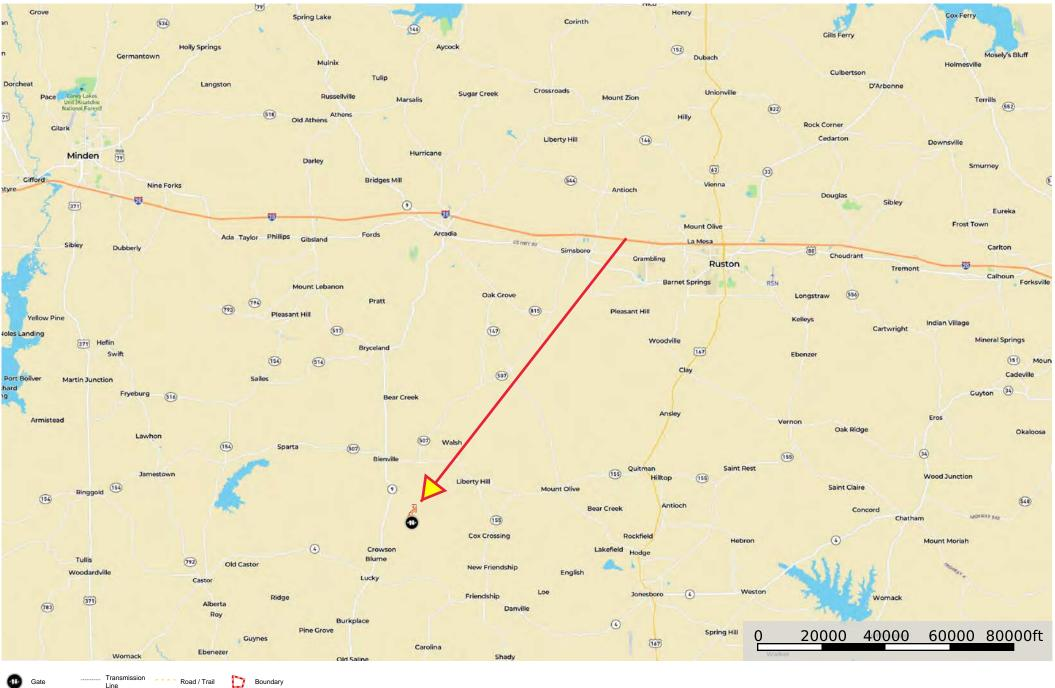
Saline 110 Louisiana, AC +/-

0

Line

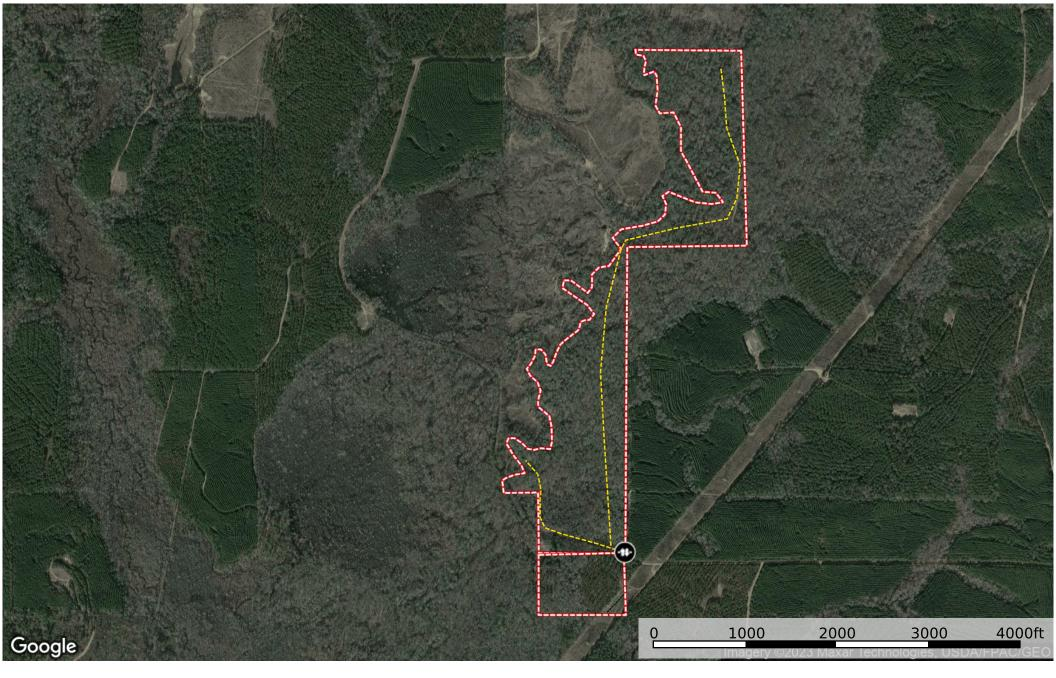




United Country - Southern States Realty P: (601) 250-0017 SouthernStatesRealty.com 4124 Highway 24 West, McComb, MS 39648





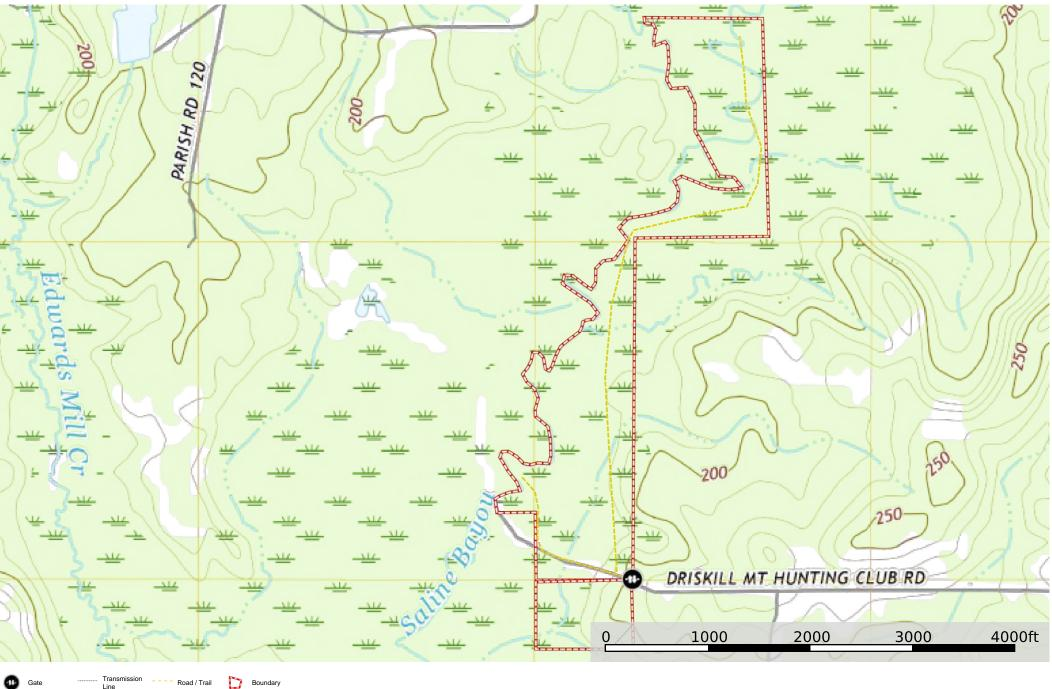


🕦 Gate Transmission ---- Road / Trail 🏹 Boundary







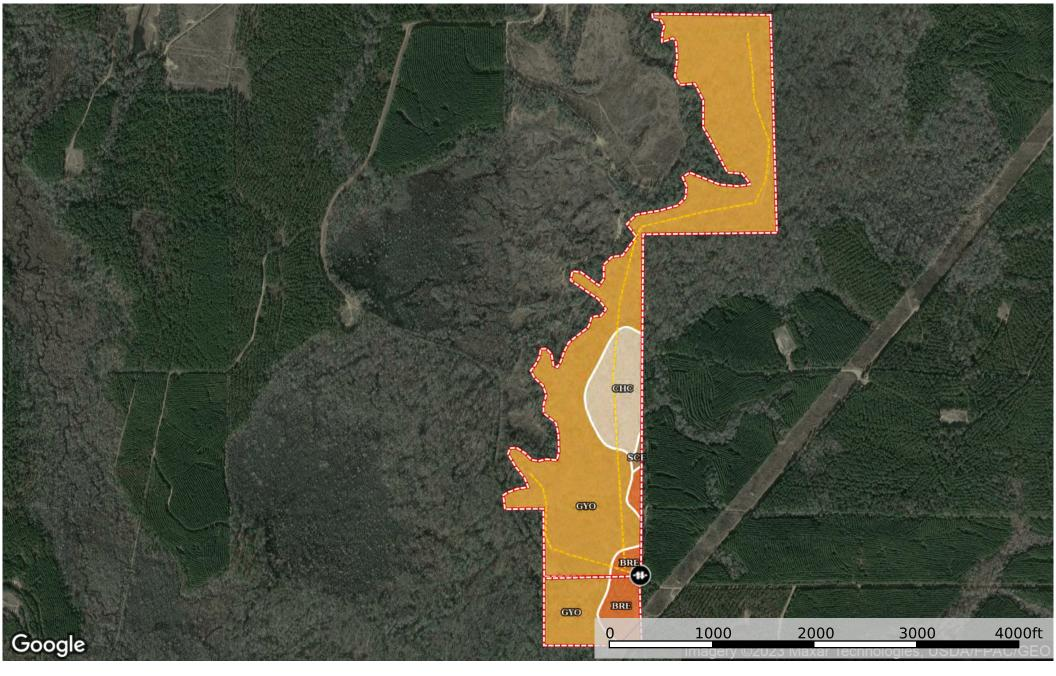


Line



Saline 110 Louisiana, AC +/-





🕖 Gate Transmission ---- Road / Trail 🏹 Boundary



| 🗁 All Polygons 118.14 ac

SOIL CODE	SOIL DESCRIPTION	ACRES	%	CPI	NCCPI	CAP
GYO	Guyton-Ouachita silt loams, 0 to 1 percent slopes, frequently flooded	97.68	82.68	0	50	5w
ChC	Cahaba fine sandy loam, 1 to 5 percent slopes	11.85	10.03	0	62	2e
BRE	Briley loamy fine sand, 5 to 12 percent slopes	8.07	6.83	0	54	4e
SCE	Sacul fine sandy loam, 5 to 12 percent slopes	0.54	0.46	0	75	6e
TOTALS		118.1 4(*)	100%	-	51.59	4.64

(*) Total acres may differ in the second decimal compared to the sum of each acreage soil. This is due to a round error because we only show the acres of each soil with two decimal.

|D Boundary 103.77 ac

SOIL CODE	SOIL DESCRIPTION	ACRES	%	CPI	NCCPI	CAP
GYO	Guyton-Ouachita silt loams, 0 to 1 percent slopes, frequently flooded	88.57	85.35	0	50	5w
ChC	Cahaba fine sandy loam, 1 to 5 percent slopes	11.85	11.42	0	62	2e
BRE	Briley loamy fine sand, 5 to 12 percent slopes	2.81	2.71	0	54	4e
SCE	Sacul fine sandy loam, 5 to 12 percent slopes	0.54	0.52	0	75	6e
TOTALS		103.7 7(*)	100%	-	51.61	4.64

(*) Total acres may differ in the second decimal compared to the sum of each acreage soil. This is due to a round error because we only show the acres of each soil with two decimal.

| D Boundary 14.37 ac

SOIL CODE	SOIL DESCRIPTION	ACRES	%	CPI	NCCPI	CAP
GYO	Guyton-Ouachita silt loams, 0 to 1 percent slopes, frequently flooded	9.11	63.4	0	50	5w
BRE	Briley loamy fine sand, 5 to 12 percent slopes	5.26	36.6	0	54	4e
TOTALS		14.37(*)	100%	-	51.46	4.63

(*) Total acres may differ in the second decimal compared to the sum of each acreage soil. This is due to a round error because we only show the acres of each soil with two decimal.

Capability Legend

Increased Limitations and Hazards

Decreased Adaptability and Freedom of Choice Users

Land, Capability								
	1	2	3	4	5	6	7	8
'Wild Life'								
Forestry								
Limited					+			
Moderate								
Intense								
Limited								
Moderate								
Intense								
Very Intense								

(c) climatic limitations (e) susceptibility to erosion

(s) soil limitations within the rooting zone (w) excess of water