



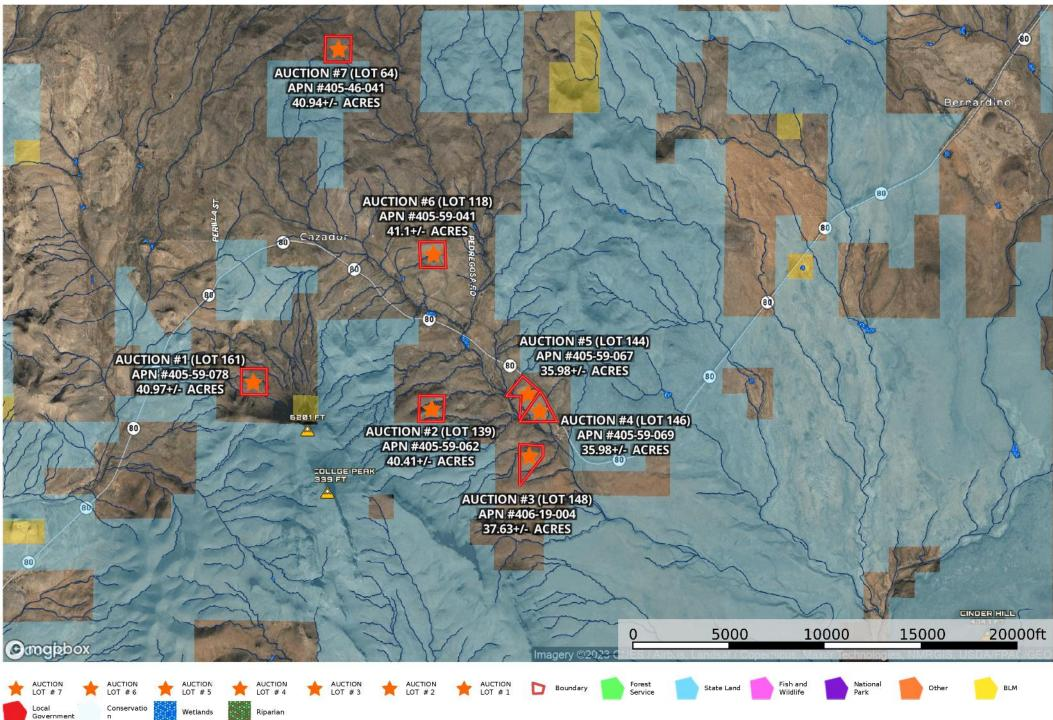
TOWNSHIP-RANGE-SECTION OVERLAY

5 T225 R28E SEC 14 T225 R28E SEC 13 T225 R29E SEC 18 R29E SEC 17 T225 R29E SEC 16 AUCTION #7 (LOT 64)	T225 R29E SEC 15   T225 R29E SEC 14   T225 R29E SEC 13   T225 R30E SEC 18   T225 R30E SEC 17   T
AUCTION #7 (LOT 64) APN #405-46-041 40.94+/- ACRES	Bernardino
NAR / / JANA	
2 T22S R28E SEC 23 T22S R28E SEC 24 T22S R29E SEC 19 T22S R29E SEC 20 T22S R29E SEC 21	T225 R29E SEC 22   T225 R29E SEC 23   T225 R29E SEC 24   T225 R30E SEC 19   T225 R30E SEC 20   T     80   80   80   80   80   80   80   80   80   80   80   80   80   80   80   80   80   80   80   80   80   80   80   80   80   80   80   80   80   80   80   80   80   80   80   80   80   80   80   80   80   80   80   80   80   80   80   80   80   80   80   80   80   80   80   80   80   80   80   80   80   80   80   80   80   80   80   80   80   80   80   80   80   80   80   80   80   80   80   80   80   80   80   80   80   80   80   80   80   80   80
AUCTION #6 (LOT 118) APN #405-59-041 41.1+/- ACRES	
7 T225 R28E SEC 26 T225 R28E SEC 25 T225 R29E SEC 30 T225 R29E SEC 29 SEC 29 SEC 28	T225 R29E SEC 27 T225 R29E SEC 26 T225 R29E SEC 25 T225 R30E SEC 30 T225 R30E SEC 29 T
AUCTION #1 (LOT 161)	UCTION #5 (LOT 144) APN #405-59-067 T235 98+/sJACREST225 R29E SEC 35 T225 R29E SEC 36, T225 R30E SEC 31 T225 R30E SEC 32 T
40.97+/- ACRES	
T235 R28E SEC 2 T235 R28E SEC 1 T235 R28E SEC 1 T235 R29E SEC 6 T235 R29E SEC 7 T235 R	AUCTION #4 (LOT 146) APN #405-59-069 35.98+/- ACRES
AUCTION #	3 (LOT 148)
APN #40 37.63+/-	
7235 R23E SEC 11 T235 R28E SEC 12 T235 R29E SEC 7 T235 R29E SEC 8 T235 R29E SEC 9	T235/R29E SEC 10   T235 R29E SEC 11   T235 R29E SEC 12   T235 R30E SEC 7   T235 R30E SEC 8   1
	0 5000 10000 15000 20000ft
	Imagery ©2023 C RESTARDUS Lands at Copernicus, Max or Technologies, NMRGIS, USDA/EPAC/GEO
AUCTION	Boundary Service State Land Wildlife Park Other BLM



The information contained herein was obtained from sources deemed to be reliable. MapRight Services makes no warranties or guarantees as to the completeness or accuracy thereof.

PUBLIC LANDS OVERLAY





The information contained herein was obtained from sources deemed to be reliable. MapRight Services makes no warranties or guarantees as to the completeness or accuracy thereof.

LOT # 7

LOT #6

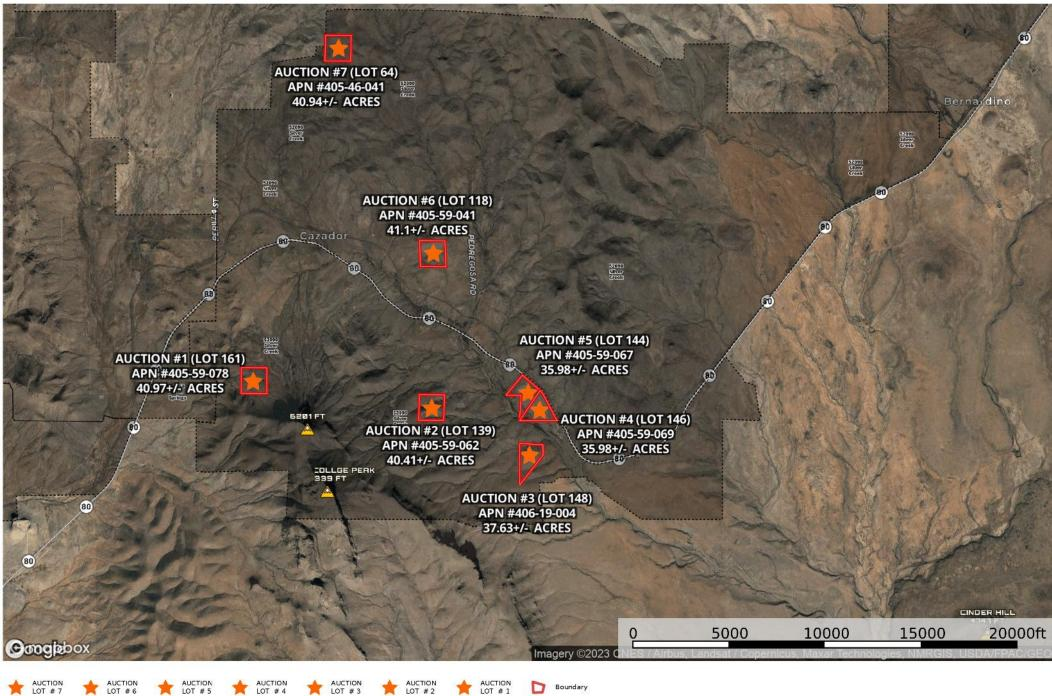
LOT # 5

LOT # 4

LOT # 3

LOT #2

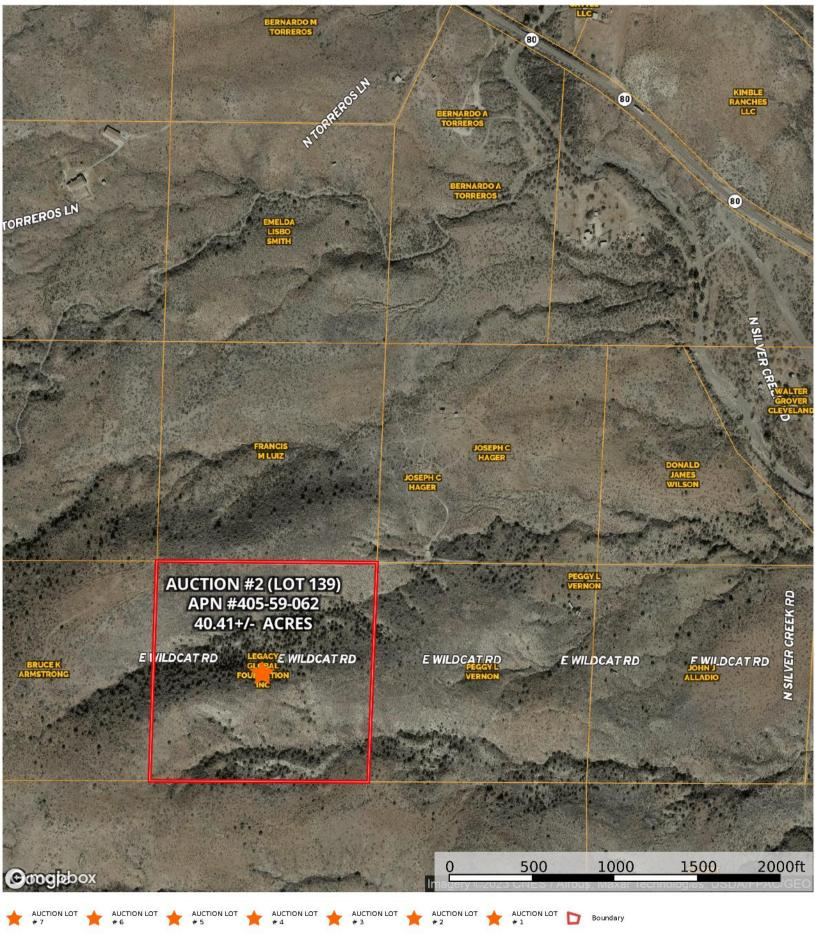
**Grazing Leases Overlay** 





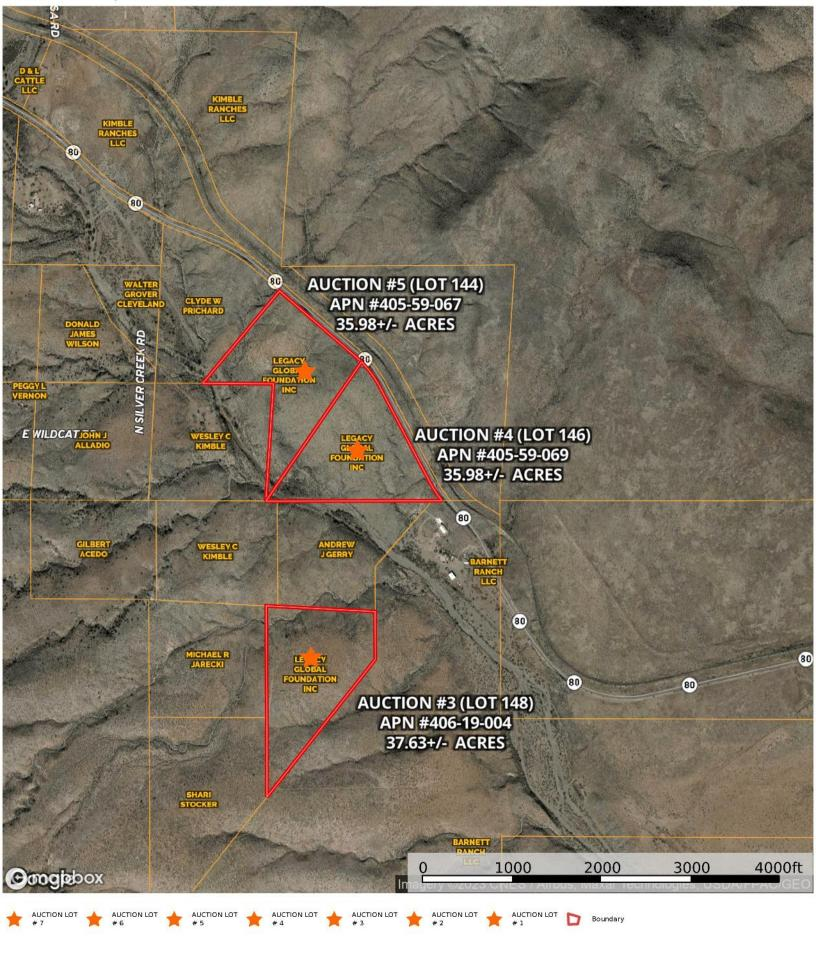








Cochise County, Arizona, AC +/-



John Payne P: 480-422-6800



