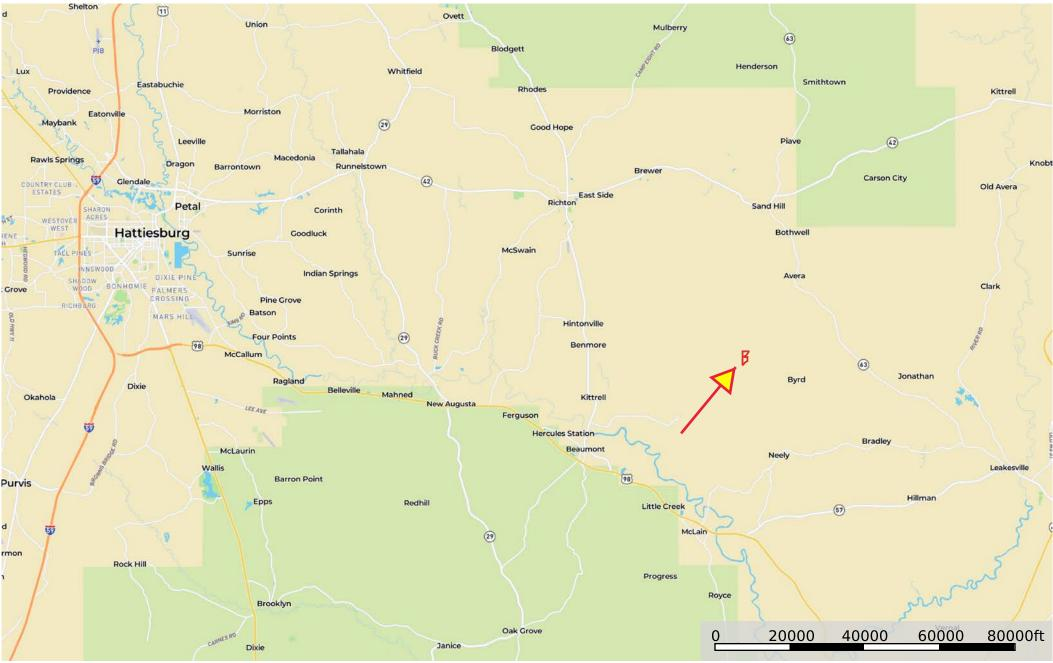
JD-48 Dewayne Smith rd Leaksville 8 house











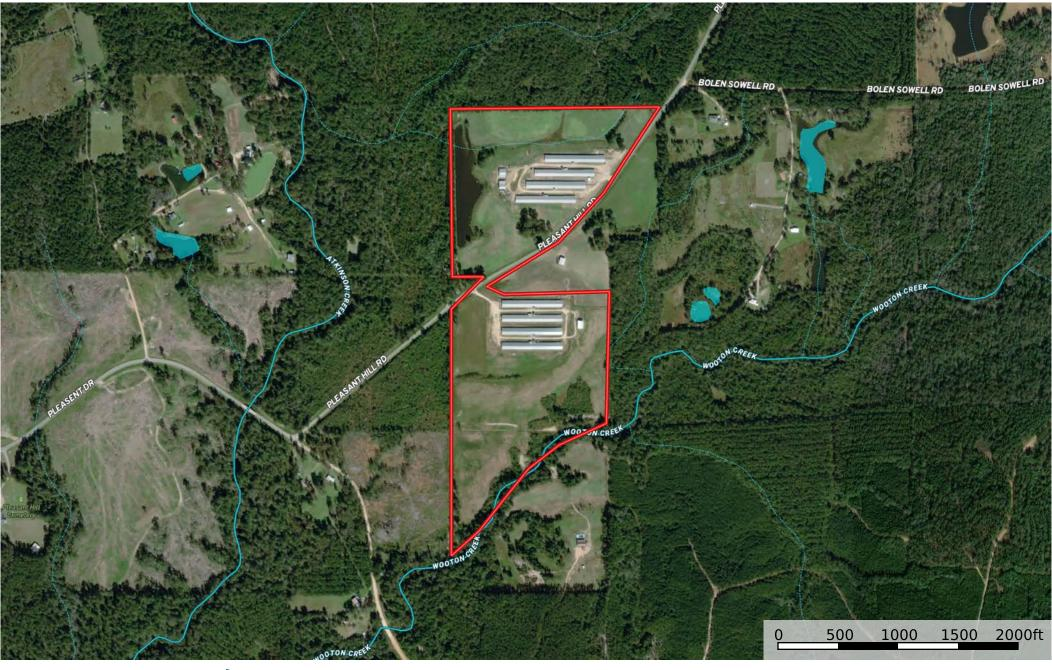












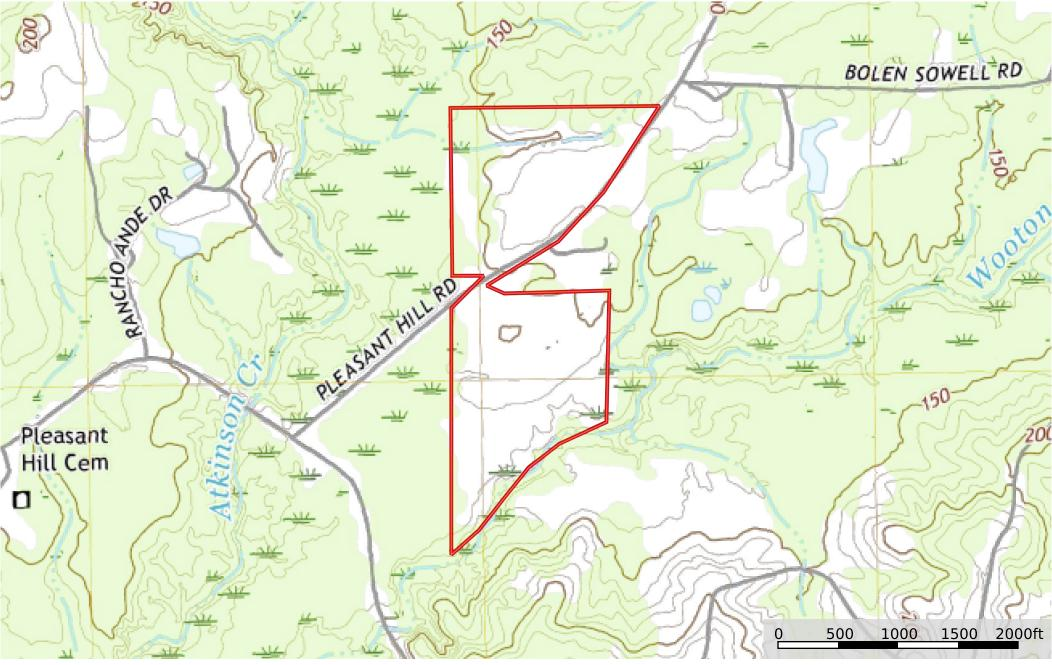
Boundary

Water Body

River/Creek







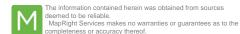












| Boundary 85.39 ac

SOIL CODE	SOIL DESCRIPTION	ACRES	%	СРІ	NCCPI	CAP
HbB	Harleston fine sandy loam, 2 to 5 percent slopes, rarely flooded	35.01	41.0	0	70	3e
MaA	Malbis fine sandy loam, 0 to 2 percent slopes	17.3	20.26	0	63	1
ShC	Savannah fine sandy loam, 5 to 8 percent slopes	14.52	17.0	0	47	3e
BiA	Bibb-luka complex, 0 to 2 percent slopes, frequently flooded	5.24	6.14	0	52	5w
HbA	Harleston fine sandy loam, 0 to 2 percent slopes, rarely flooded	5.14	6.02	0	70	2w
QuA	Quitman fine sandy loam, 0 to 2 percent slopes, occasionally flooded	4.75	5.56	0	44	3w
ShB	Savannah fine sandy loam, 2 to 5 percent slopes	3.43	4.02	0	54	2e
TOTALS		85.4(*)	100%	-	61.47	2.62

^(*) Total acres may differ in the second decimal compared to the sum of each acreage soil. This is due to a round error because we only show the acres of each soil with two decimal.



- (c) climatic limitations (e) susceptibility to erosion
- (s) soil limitations within the rooting zone (w) excess of water