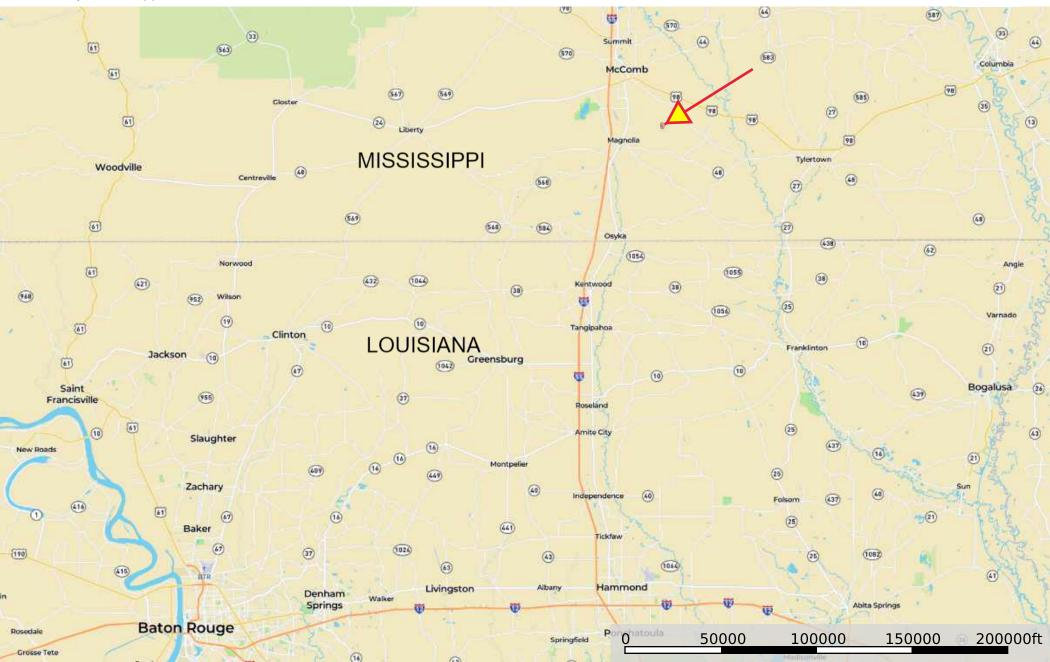
## 52.87 Acres - Joel Lang Rd - Pike - Griffin Timber LLC

Pike County, Mississippi, 52.87 AC +/-





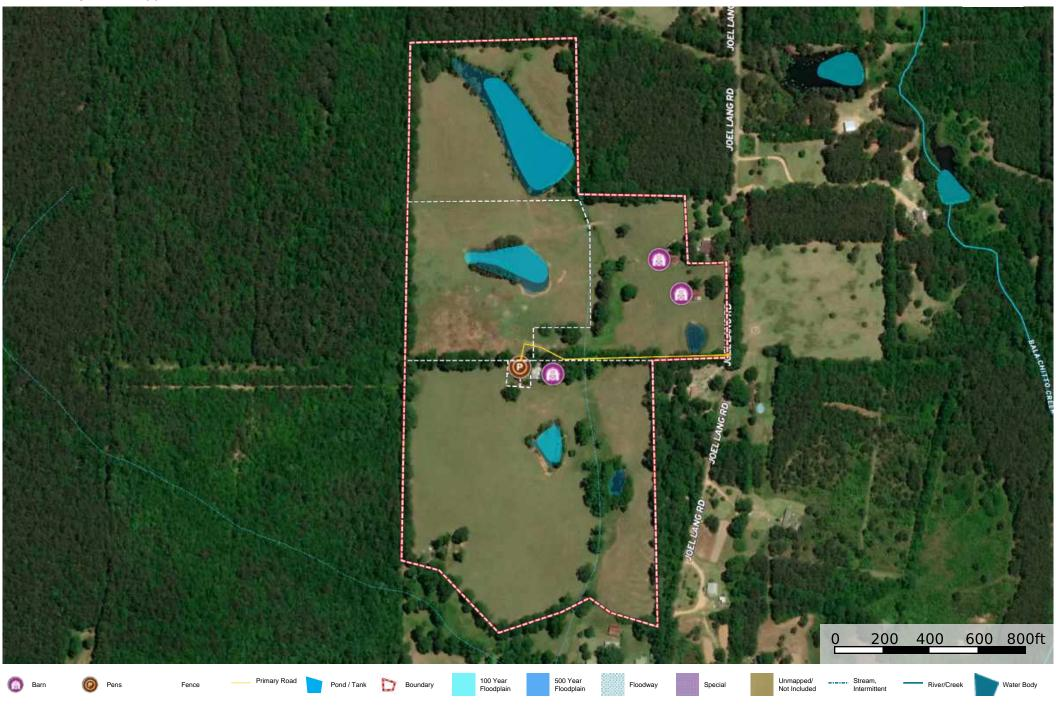


Boundary

Pond / Tank

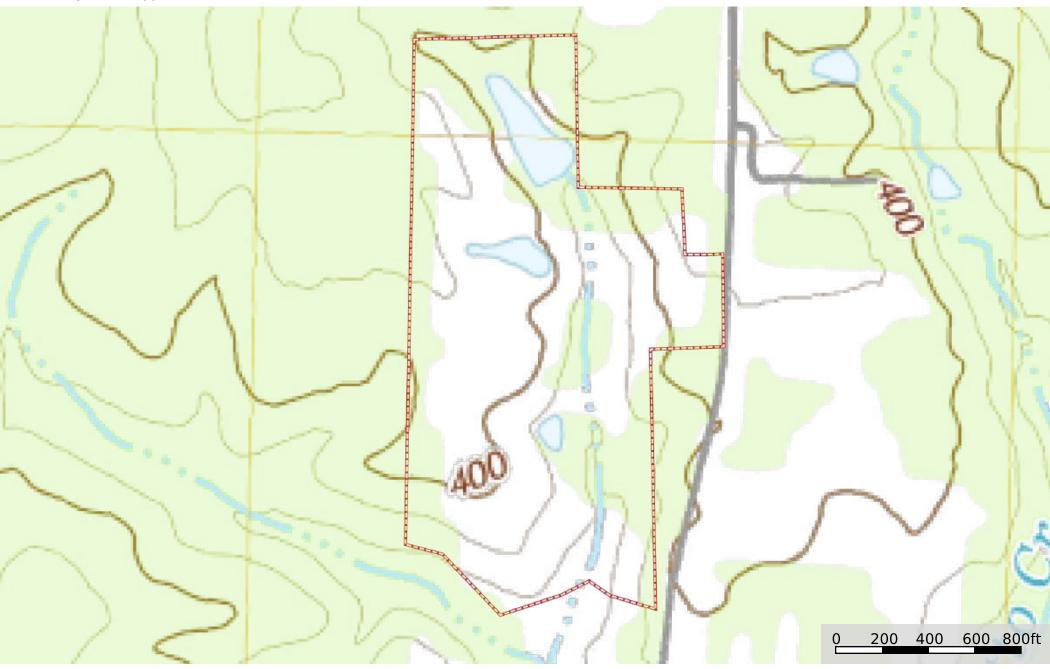
52.87 Acres - Joel Lang Rd - Pike - Griffin Timber LLC

Pike County, Mississippi, 52.87 AC +/-



52.87 Acres - Joel Lang Rd - Pike - Griffin Timber LLC

Pike County, Mississippi, 52.87 AC +/-







## Boundary 55.77 ac

| SOIL CODE | SOIL DESCRIPTION   | ACRES        | %     | СРІ | NCCPI | CAP  |
|-----------|--|--------------|-------|-----|-------|------|
| SnB2      | Savannah silt loam, 2 to 5 percent slopes, eroded          | 22.51        | 40.37 | 0   | 29    | 2e   |
| OrC3      | Ora-Ruston complex, 5 to 8 percent slopes, severely eroded | 16.74        | 30.02 | 0   | 39    | 4e   |
| Kn        | Kinsey soils (mantachie)                                   | 7.72         | 13.85 | 0   | 60    | 2w   |
| OrC2      | Ora-Ruston complex, 5 to 8 percent slopes, eroded          | 7.18         | 12.88 | 0   | 41    | 3e   |
| W         | Water  | 1.62         | 2.91  | 0   | -     | -    |
| TOTALS    |  | 55.76(<br>*) | 100%  | -   | 37.0  | 2.75 |

<sup>(\*)</sup> Total acres may differ in the second decimal compared to the sum of each acreage soil. This is due to a round error because we only show the acres of each soil with two decimal.



- (c) climatic limitations (e) susceptibility to erosion
- (s) soil limitations within the rooting zone (w) excess of water