

## ater 5 IN MART

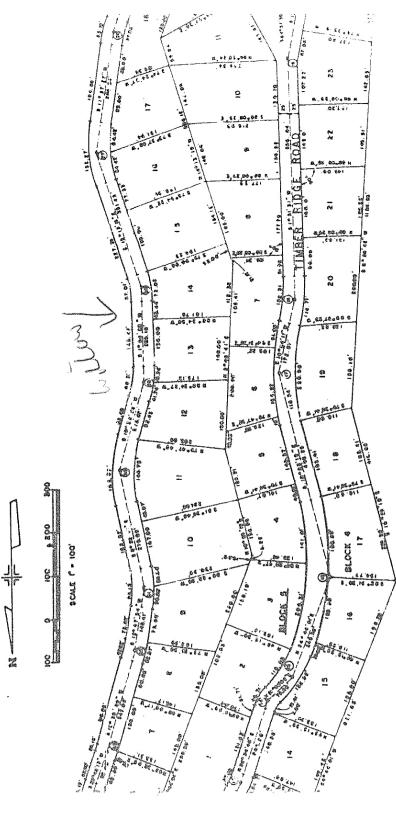
ACC \$1.525

COLORADO COUNTY. 

This map/plat/ILR is being furnished as an aid in locating the herein described Land in relation to adjoining streets, natural boundaries and other land, and is not a survey of the land depicad. Except to the extent a policy of title insurance is expressly modified by endorsement, if any, the Company does not insure dimensions, encroachments, distances, location of easements,

matters shown

acreage, or other Except to the Company do



CREW LASTALL A AND THE CANTENDUS TI AND THE CANTENDUS TO D DATA THE THE TANK AS MAN I SYSTCH DEDICATED ABOUT H T SYLOD FEET EACH SIVE OF ON THE EASTERLY A DISTANCE OF B2.0 BLOCK 6: TNEHCE B2, TO A MONET ON T C FROM WHICH PORT THE NORTH SOUTH, RANGE 69 BEST PEARS SAMTA 2 A 1650 service and mater A AVENNE LITIES AND DRAIMAGE FUR DRE STREET STOTEM DEDIC THE STREET STOTEM DEDIC 統1 08 18331 112 DO DECATE TO THE PUBLIC 58 95.1 Gny -UTILITY AVENUES F 21 ENZNTS FOR UTILITIES 8. ACCESS TO THE ST HILETICH OF A RISHT D CRIDED AS FOLLOWS. NOVINE BURNECT THESE STREETS DISTANCE OF 3812 COLORADO MIGHTERY N LANK WHICH EASENIN ٤ 8 MPPUATE HAHCE 3, NAM ALEO BY THESE I RED TO PUELIC I MAINTAIN AND LAST CORRECT ( ALBO CENTERLIN AGD 00" 35' 25 SE TEN 2

иіткеза оци намоз анр зеаів тиід 15 ору об маяси 1967. Гитанаей белектомитом COLORADO HIGHWAY NO. 67 OF SECTION 6. TOCACHIP 14'8 DISTANCE OF 6123.62 FEET. ۲.

222 3 4485 IN THE STATE PLATTED UNDER WY THEREOF TO THE 3 02 TRACT AND WURDINISIUN ENGINEER PROFESSIONAL 1, 2038РИ С Н Тааст висира Ассиратегу

T RIANGU BEANINGS NOWTH AS

-

320312

10

N 4045

024

THE FOREODING ENGINEER'S (ERTIFICATE MAS SUBSCRIBED OF JAANAAB

1

THE FUREOOING WAS SUBSCRIDED TO BEFORE WE THIS 16 LA DAY OF MANNED

June + This of the paraion

ATTERT Tentopenan A. Render prod

1 1967

Reality

DEL STARY

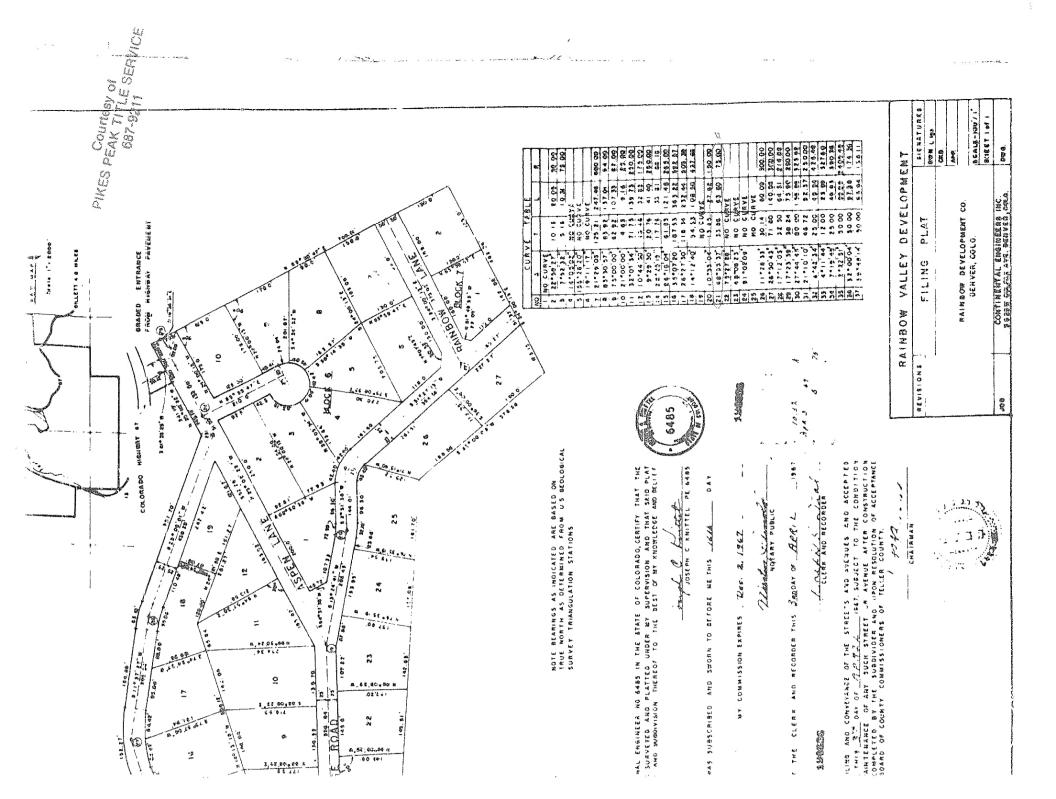
WY CONDISHON EXPIRES

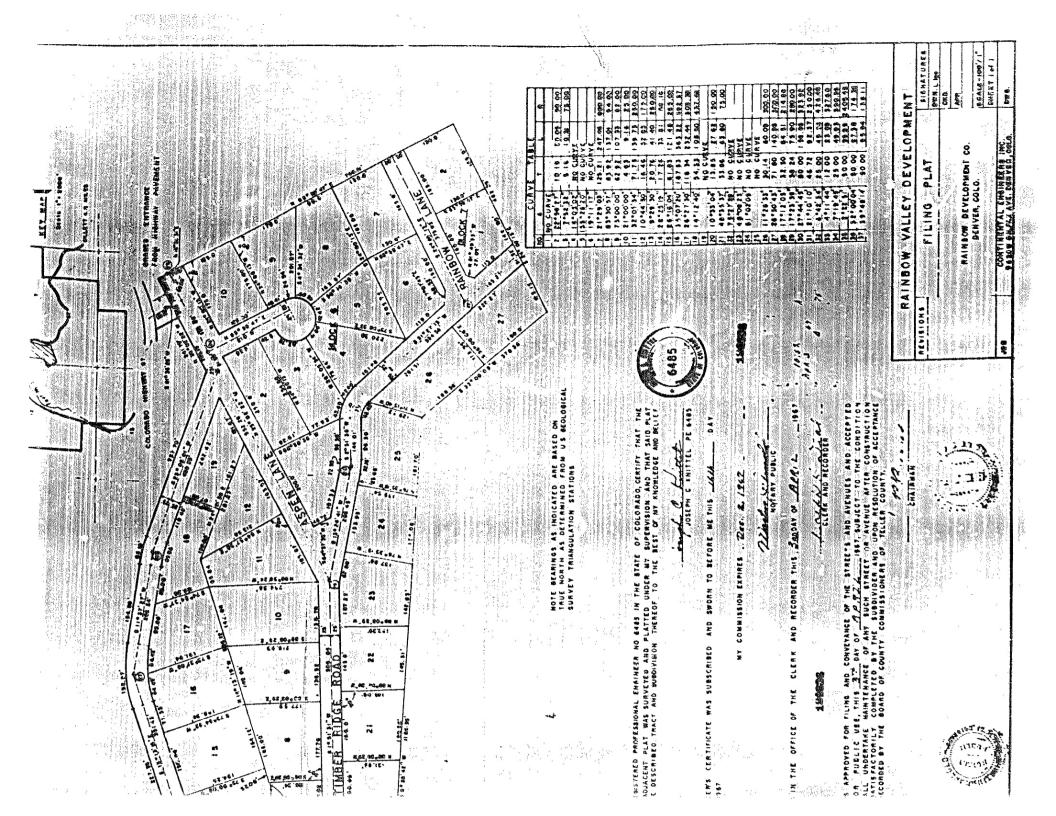
1

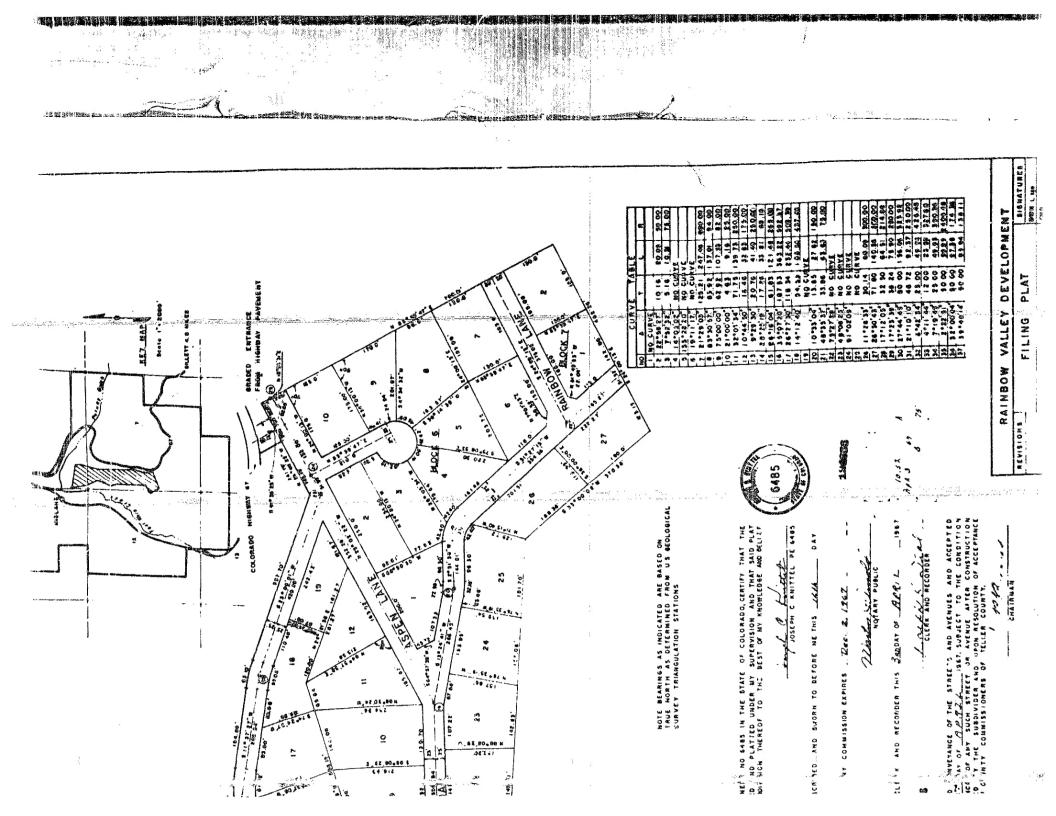
23919XJ

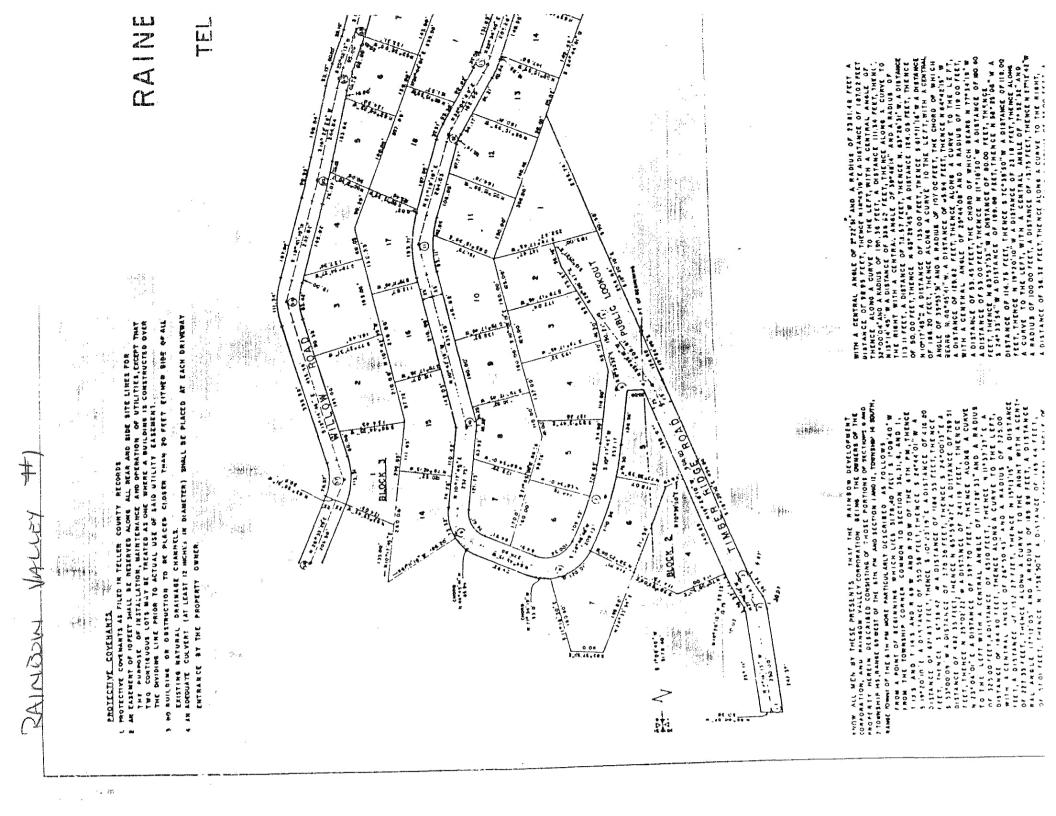
COMM15310N

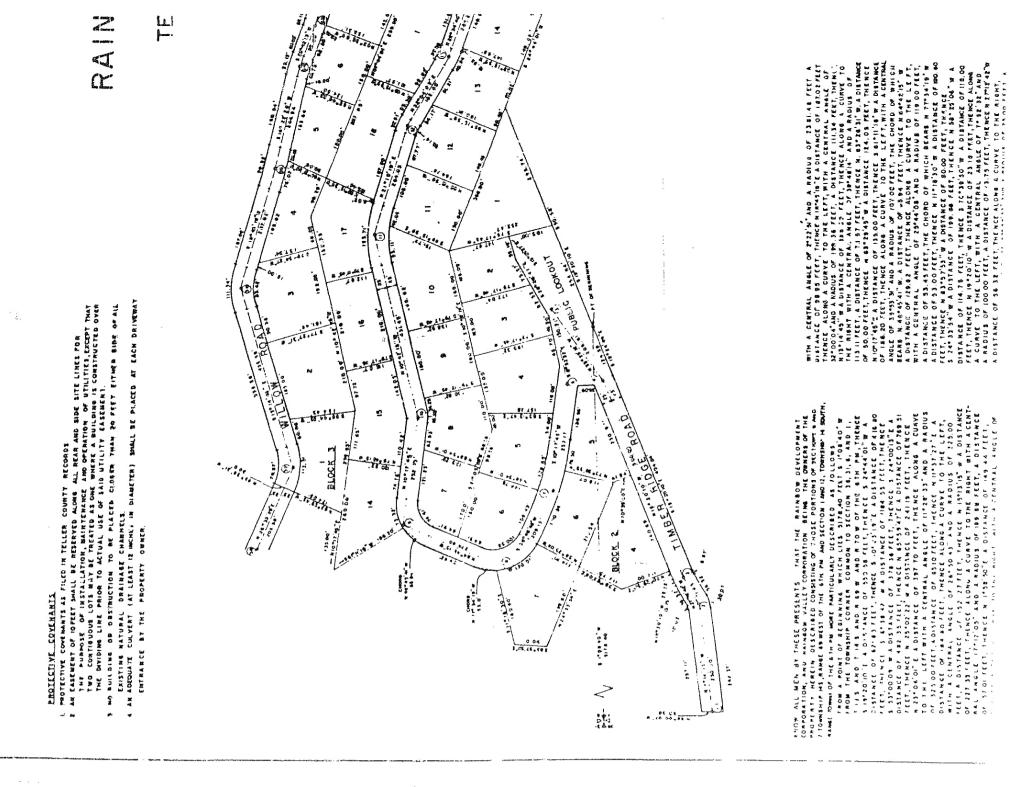
1.











5. 3

THREE SHIDIE SHEDIE STREET TIREST ALOHA & CURRENT OF THE PARTY I 38642 AIR 398381 1333 CITE 10 33881613 4 1811 95 518 40 601078 A CHA CH PITT TO SIGHA JARTHED A MITE TTEL THE OF EVALL \* ANONE TONENT 1934 OF 25 10 DOMAISIC + 3\_412+162 # 3343\*1 CA 9. 11. 99 940 9 390102 04 20180 1131 08 201 40 501028 4 04 99.11.4 R TIGHT JARTHES A HTIG THOMA SHE OF BYRUS & CHOIA BORSHI, TIST D 214 HCE OL + . 05 1151' 1HENCE H 13. 20, 53 E Y DALANCE DL 510 02 THEIR OF THENCE OF THENCE ALONG & CURVE TO THEIR 3,00,572 00,572 00,000 00 833 00,572 00 572 00 572 00 572 00 572 THE RIGHT, WITH & CENTREL ANGLE OF 21"10 10 4HD ARA AND A DISTANCE OF 133 17 FEEL THEN CE ALONG A CURVE 3043m1,1331 16 38, 10 30441810 4,7331 56 8+1 10 201044 8 0#4 "25 15 TT TO TIONS ISTUNIO & HITE , TTTL OF TYRUD & OHOLA TON THI "1333 TO 26 10 30 NEISIO # 3 42 27.41 # 208 PHL "1331 12 89 30 35 MATZIG A 1333 00 444 10 CUIDER P 088 31 THENE ALONG A CUANT IN THE RIGHT BITH & CENTRAL ANGLE OF 133, \*\* 64: 10 30 415 4 3.05 65.1 H 3083H1 1331 10 16 10 ADEATCIC A TITT DE CEL TO EULONA A CHA CO TITTA DE LES -1237 - HTIM THUR SHIDT SVENS & CHAS & TOTAL BILL TST . CC 151 00 521 10 SUICER & ONA (+ 05 10 10 10 10 10 10 10 10 10 10 TTANEL OF THEND & DRUT ALENT TTANE TO THE LEFT. TO THE LEFT WAY CENTER OF INTER 35 THE THE THE THE SYAND & DHOLA BUNKHT, TBEN OT THE AD BUNKTEID & THENE H 16 684 10 33NATRIG & 3'TA 42" 6 N 33N 3N1 (331 22 55 10 134412:0 # 3 \$1,00.42 \$ 30N 3ML 1334 94 914 10 33541510 # # 60 00.15 \$ 1 341 1133 25 881 10 33841510 0 8 (7 85 9 5 1) 4 (4 1 1 1 3) 00 91 + 10 30 H # 1 510 # 7 61 61 0. 2 304 341 1 37 1 4 8 29 . 0 31 # 15 . A W 10 ++ -> 5 2 3 3 4 1 1 3 3 6 6 6 5 9 3 7 4 2 4 9 10 5 4 1 2 BONBHT, MA WIR BWT 70 W 07 8 GHA # 04 8 GMA 241 1 GHA 2211 .1 044 .8.15.45 KOITOSE OI HOMBOD H3H490 RINCHADI 3HI WORT # . 00 BO . 1 5 1334 00 0/15 5313 K31H# 34: 47:336 10 14:04 # #085

SECTION SE CIENCE STA PR MORE PROFILE SECTION SE TOLLOWS ONA P THOUTORE NO ENDITADE JOPHI TO UNITERENDI GIGIKIEJU KIJAJH YIR 34 ONG THE DO SATAND THE DHIJE HOITAPORPORTION YALIAN WORNING ONE , HOITATOPOD INTER OTART AL AL AL THE SINTER AL AND A DEVELOPMENT

ditte

51 az

10 20

A Leuise :

E.

2 300

0. 02 .....

D+ +++ A .........

.1 142

6 751 -1.1 7

.....

70

20

a .

I LING A BINKA ADGHITH. 多碱角酸 急出于 男子自动口 新田口田品 转位量的多数 老人 医白血白喉 网络布 医丁马鱼虫工 白下丛: GILINTA ONN ONGIAIGENE ING GITI IS OL IMYS ANI GISATE INTH PRIMMIAJE TO THION THI OT ,133 4 4 4 411 10 30 MATEL A FELATEL S FERT, THENCE 5 19"20'10 & 2 0105' PL 494 34 THENCE TO B TO MATELO A T314 0000 TO SUIDAR A CHA TT TET TO BJORA OF 34 32 TEET, THENCE ALONE & CURRE TO THE RIGHT WITH & CENTRAL FEET & DIGTANCE OF 30 DI FEET THENES 5 2712 43"E & DISTANCE CO.ET TO BUILD A GHA TE BE TS TO BIRM JARTAS & HILW DITITACE OF 2413: FEET, INEMCE SLOKE & CURVE TO THE LEFT A B " 51'41'4 & 3083HT , TER OF 00 TO 50MATED A W TO 00 "BE N FEET TO & POINT ON THE CENTERLINE OF A SERVICE ROAD, THEMORE 11 122 10 30HATE 10 4 W CI 4 \*\*\*\*\* 304 3HT ,1331 50 01 10 334415.0 A TITT OG 25 TO EUIGAR & DMA TITE TO BIANA JARTHIT A HINW A DISTANCE OF 56 32 FEET, THENCE ALONA A CURVE TO THE RIGHT,

AND AN UNAL LEFT, WITH A CENTRAL ANGLE OF T" 347 DT 34NUD A DO 211 TO TIMATEIO A W 02 92021 2 308 3HT , 1934 61 40 308 ATEIO A W 00 03 00 H ISASHI, 1331 M . 001 90 30 M . 121 A W . 22 22 22 2 TONENT , TEER 00.06 TO EDMATEND & W "EFT2"EE # EDMSHT , TEER CO. 020 10 334 41210 4 2 02 81"11 # 53 83 41 ,133 00 56 10 324 41210 60 W CI PECT & SEASE HOINW TO UNOND SHT TITT SO EE TO BOMATERO A WITH A CENTRAL ANGLE OF 25"44 OF AND A RADIUR OF 118 00 FEET, A DISTANCE OF 124.82 FEET THERCE ALONG A CURRE TO THE LEFT, # .51,2+.++ # 33H3H1 '1331 +4.56 # 33HF1E10 T # 1+.5+.9+ # ###38 ANGLE OF 19"12 " AND 4 BADWS OF 107 00 7EET, THE CHORD OF WHICH OF 186 20 FEET, THENCE ALONG A CURVE 10 THE LEFT, MITH A CENTRAL TONVIEN T & SI, H. IS & TONS 41 'L334 00 48. 30 35N41516 Y 3.24, 11.01 H TOH BHT , THER 20 MAT I DIALIZED & # "64 45" 56 H SOM SHI , THER CO & NO TIS HI FEET, A DISTANCE OF TO ST FEET, THENCE H. 63" 26" 21" W A DISTANCE THE RIGHT & CENTRAL ANGLE OF 39"4514" AND & REDUCT OF OT JVRUD & BHOJA HOM INT , THE RE EEE TO BORATEID & W "ED MITEIN 32.00.04 THAT TENING OF 133 DE CEL OF STANES IN 34 FEBT THENCE THERE ALONG & CURVE TO THE LEFT, MITH & CENTRAL ANGLE OF 7339 50781 90 30447510 4 3 01 200 8 10 10 11 1233 55 25 30 30447510 A TEAR DAMAL ANGLE OF 2"22" MUS A ANDINA OF TEAL ANTIN

37:15 0 49

DITENd : " "

18 000

LONDO,

-04

10-141 81

11

Let sign a C

6 0.00

13 14 17

(OL

.....


A. C. . . . . . .

4 842 5. 4s. 41 . Ot .

W 20 TITS & THE TTER CT. CI TO SOMATCH & THE WOOD TO EUGLE & (#1 #1:# \$SUSHOD 15 U HI 10 0354 # 30 N#F#0 02 9 #134 . NOITARD4403 Y3JAY W08H68 AN HE REPORT DE TROSTES DE COSSICOSSERS SES BRIODESCO INT LONG CHIER STATE & State WY LABLIN and the second

18 4 5127 BORNEN Bet He Fue THINI SJARS CHA COMAN RUG SEBUTIO 4 10

# 05. 36 + # # 0+11+ #CE C2 0153 05 1EEL Par to server a store a fir word a source to server is as CONTRACTOR OF CONTRACT MICHAEL MO OF LOCA DANCE DANCE 4 541 1 7 15 1 CENTERJINE DESCRIPED AS FOLLOWS: FROM A POHNT OF TANKING ---- H H # THE PARTIAN ONA SUTINTU POT STREABEAS ORLA WEOME >> Lingente der maisisione mit mitte fliche seens ARE WAY APTAW COA TTUITU TOSACUE SONDAR OT , 2 SOMAN STRUMA I MOIL ANT TOWTEN HOITATINAS PERMAN CHAL TILLU TIMP OF CHAL



60 43 80

c :

ALL ALL ALL

لر م

71

\$ 3

FIATE OF

15311V

2 4-1-7 110:411 20110:000 Am COUNTY TO YINUOD SS in the second 1035

L WOOTH !

#08Hi75

HIAIAXI HORDEREDD LE

21

00 34

1.0%

12

a 1

1. 1

2 2019

213

2

13

\$1

VEOTE

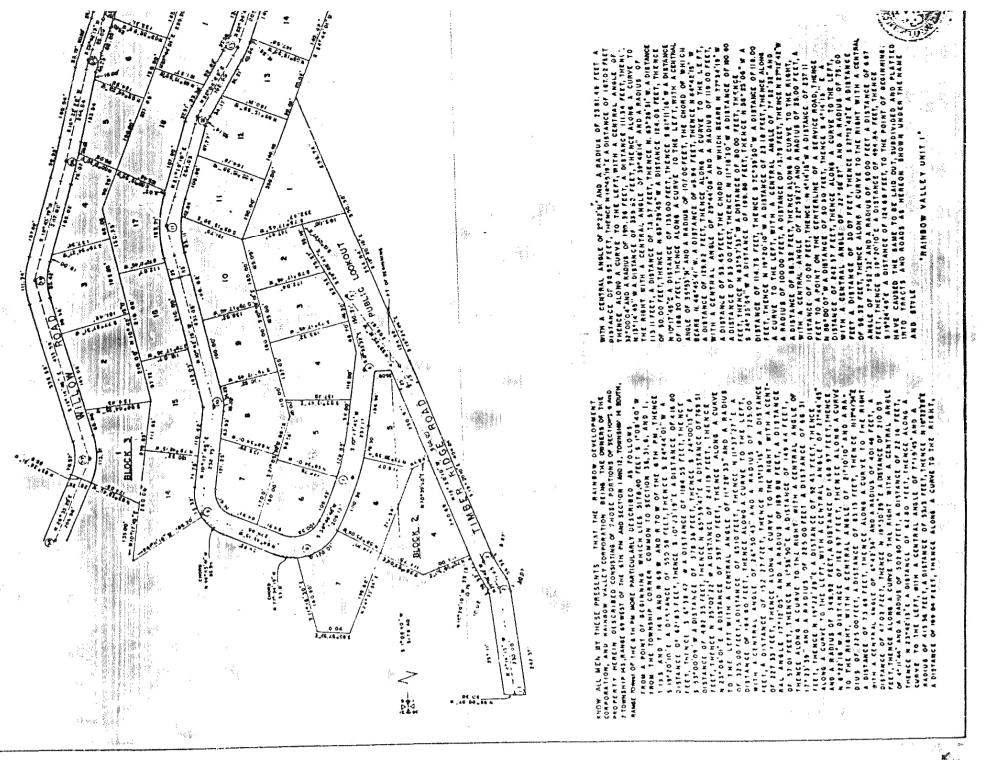
ر 4 ا

257

1897 : 11

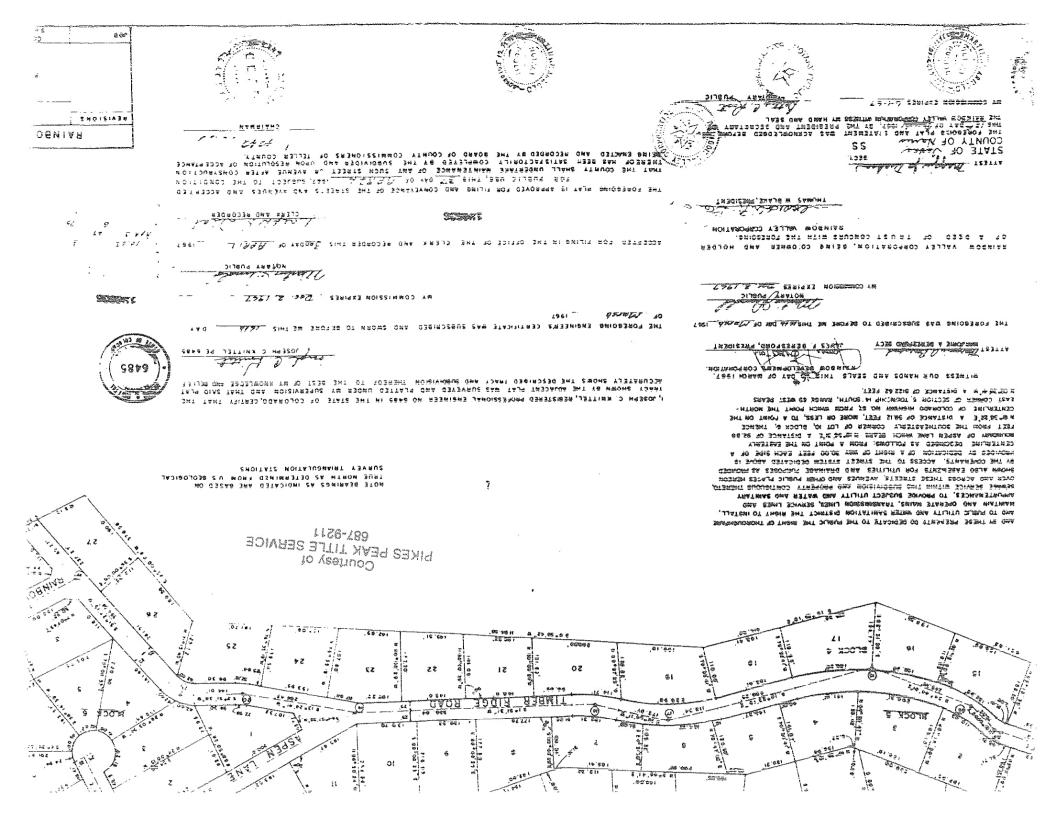
::::::


100.000

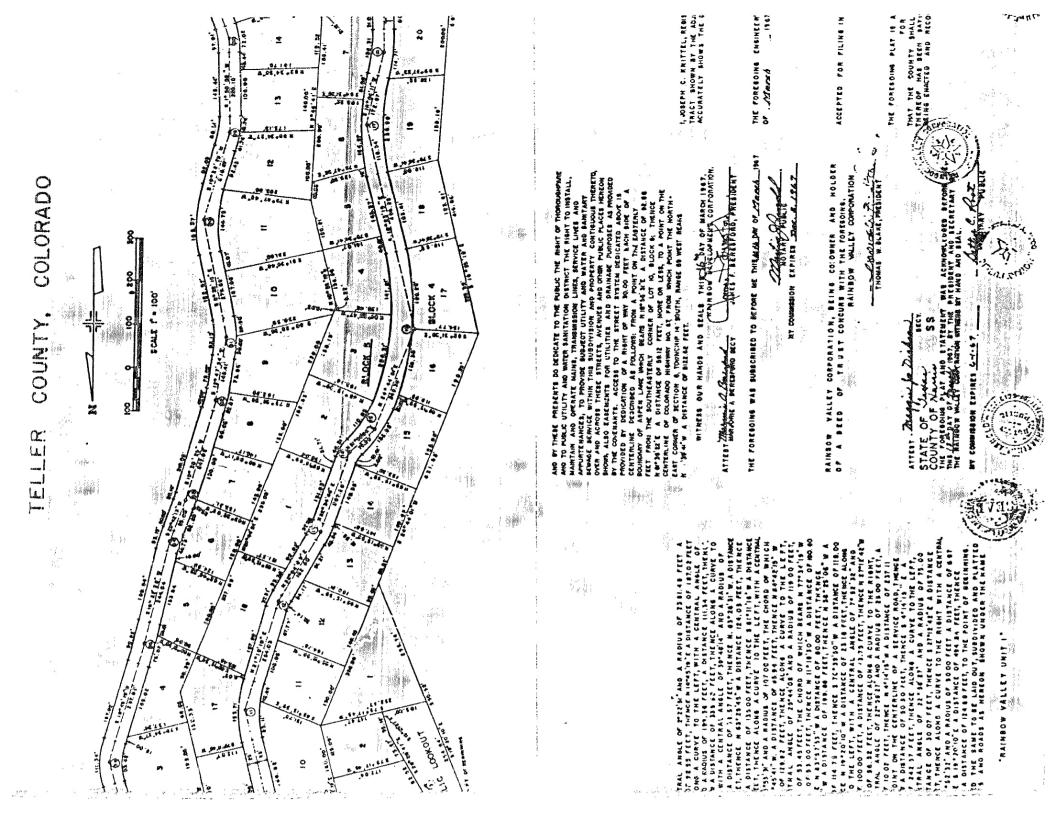


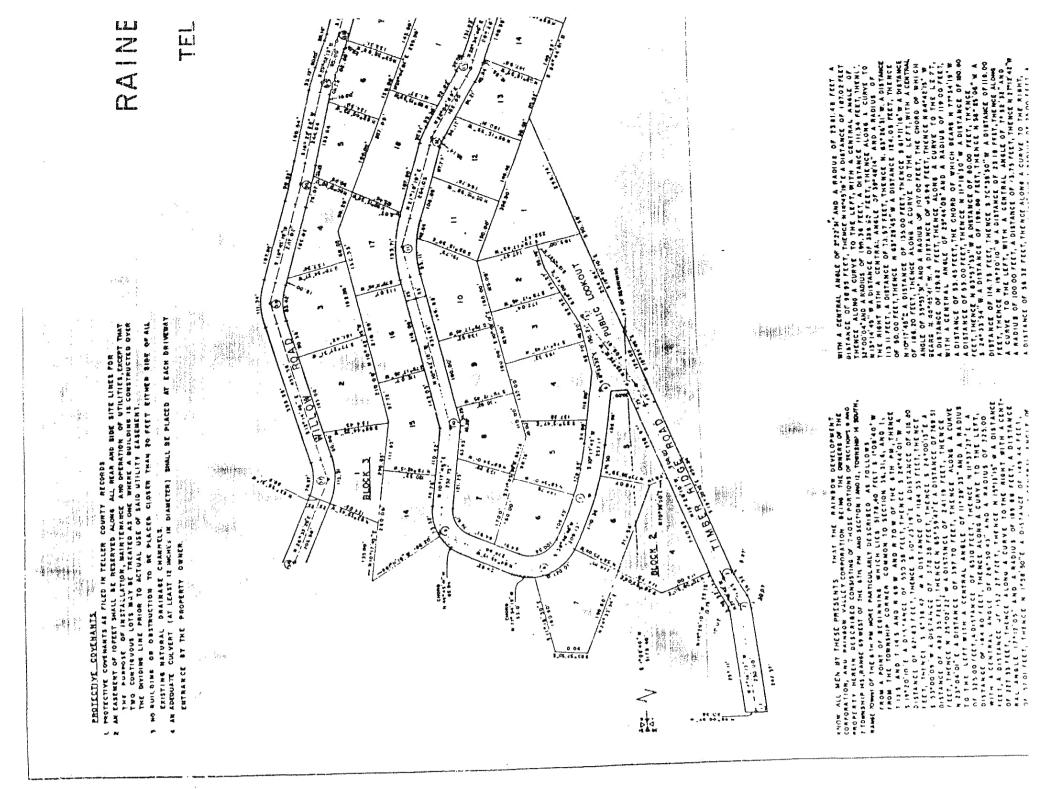
Ę.

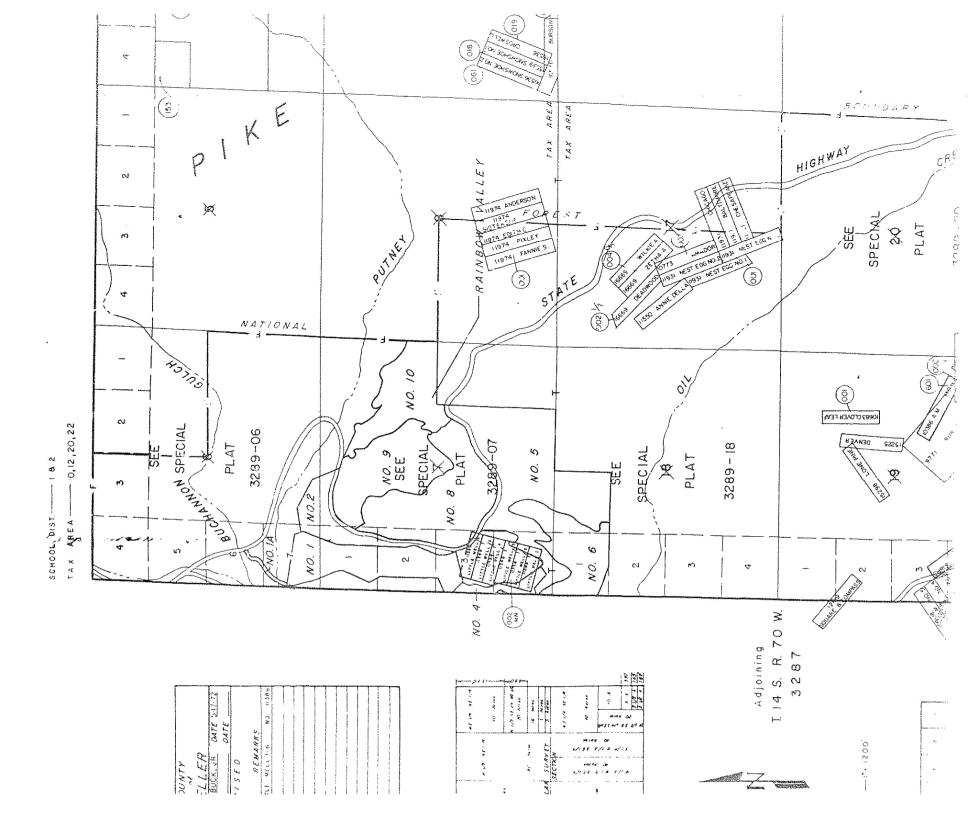




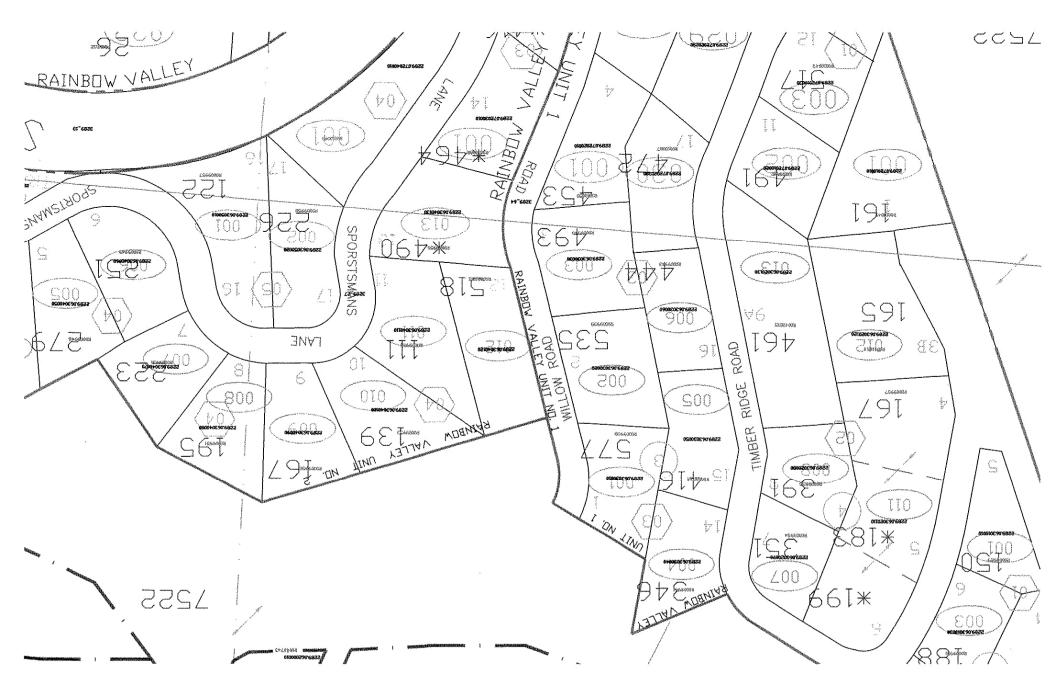








۲ ۲



17 LATTER MCENIAL