

### Blue Ridge Land & Auction Co., Inc

#### **Online Auction Bidders Agreement**

Buyer agrees to immediately enter into the Real Estate Auction Purchase Contract approved by Seller, if declared the high bidder (winning bidder) by the auctioneer during the following auction:

AUCTION FOR - Chad R. Conner

AUCTION LOCATION - Online at www.BlueRidgeLandandAuction.HiBid.com

AUCTION DATE - Thursday, May 26th, 2022 @ 4 PM

\*\*\* Bids at 4 PM extend auction 2 minutes, and each bid during extension(s) restart 2-minute extension

See Paragraph 16 that addresses the "SOFT CLOSE".

<u>AUCTIONEER</u> – Matt Gallimore (Broker/Auctioneer) of Blue Ridge Land & Auction Company located at 102 South Locust Street, Floyd VA 24091 (540-745-2005) has contracted with "Seller" to offer to sell at public auction certain real property.

#### OFFERING -

Legally described as: Tax ID # 20-3 / Big Run PC 2 – 389B, Parcel 1; Consisting of .39 acres and improvements

More Commonly Known As: 1483 Daniels Run Rd, Check, VA 24072

- Online Bidding Open NOW
- Online Bidding <u>Closes</u> on Thursday, May 26th, 2022, at 4:00 PM (EST)

Bidder agrees that they have read and fully understand the Online Auction Bidders Agreement and the Terms and Conditions of this auction.

It is solely bidders' responsibility to contact the auction company at (540) 745-2005 with any questions regarding the auction, purchase agreement, or terms & conditions, prior to placing any bids in said auction.

#### **Online Auction Terms & Conditions**

- 1) **Seller Confirmation Auction:** The property is being offered in an Online Only Auction, with all bids being subject to the Seller's approval.
- 2) Bidding Registration: Online bidder hereby agrees that they must be properly registered for the online auction. If you need assistance with registration, contact Heather Gallimore at (540) 745-2005 or by email at <u>brlanda@swva.net</u>. Seller(s) may at their sole discretion request additional registration requirements from any bidder unknown to them or the auction company.
- 3) **Bidding Opens/Closes:** The Online Only Auction bidding shall be opened and begin closing on the dates and times stated above, subject to the soft close feature as outlined below in (#16).
- 4) Property Preview Dates: It is highly recommended that all bidders personally inspect the property prior to placing any bids in the auction. Property inspections are the sole responsibility of the bidders. The property may also be inspected by scheduling an appointment with the Auction Company at (540) 745-2005 or Auctioneer Matt Gallimore at (540) 239-2585.
- 5) Cash Offer/No Financing Contingency: By participating in this auction, bidders hereby agree that their bid shall <u>NOT</u> be subject to the bidder's ability to obtain financing. By placing a bid in this auction, bidders are making a "cash offer" to purchase the property. Financing is NOT a contingency in the purchase agreement. However, if a bidder decides to purchase property with a loan, they should make sure they are approved for a loan and that lender is capable of completing on or before closing date.
- 6) Buyer's Premium: A Ten Percent (10%) Buyer's Premium shall be added to the final bid price place online, which will determine the Total Contract Sales Price. Bidders hereby understand that the Buyer's Premium shall be added to the winning bid to create the Total Contract Sales Price for which they are obligated to pay for the property. Example: (winning online bid \$100,000 + 10% buyer's premium = total purchase price of \$110,000).
- 7) Purchase Contract: Winning bidder hereby agrees to enter into the Real Estate Auction Purchase Contract which has been approved by the Seller, immediately upon being declared the Successful Bidder by the Auctioneer. Upon the close of the auction the winning bidder will be forwarded via email an Auction Real Estate Sales Contract to purchase the property. A signed copy of the Auction Real Estate Sales Contract must be received by United Country | Blue Ridge Land and Auction no later than 24 hours from the time said Purchase Contract was sent to the winning bidder. The Auction Real Estate Sales Contract may be e-signed, hand delivered, faxed, or scanned and emailed. A sample purchase contract is available for review online prior to placing any bids in the auction.

- 8) Earnest Money Deposit: A <u>\$5,000</u> non-refundable deposit will be wire transferred or hand delivered in the form of certified funds to United Country | Blue Ridge Land and Auction no later than 48 hours following the close of auction. See closing agents contact information below. The balance of the purchase price will be due in full at closing.
- 9) **Closing:** Closing shall be on or before **Friday**, **July 15**<sup>th</sup>, **2022**. Buyers will be afforded the opportunity to close via email, mail, and wire transfer of certified funds.
- 10) Easements: The sale of the property is subject to any and all easements of record.
- 11) **Survey:** No survey is required to transfer title to the property and the Seller shall not provide any additional survey. If the Buyer desires a survey, it shall be at the Buyer's sole expense and shall not be a contingency or requirement in the purchase contract.
- 12) **Possession:** Possession of the property will be given upon payment in full of the purchase price and transfer of title, at closing.
- 13) **Deed:** Seller shall execute a general warranty deed conveying the property to the buyer(s).
- 14) **Taxes:** Seller shall pay any previous year's taxes (if due), and the current year's real estate taxes shall be prorated to the date of closing.
- 15) Online Auction Technology (Disclaimer): Under no circumstances shall Bidder have any kind of claim against United Country Blue Ridge Land and Auction, Broker of record, or anyone else, if the Internet service fails to work correctly before or during the auction. Online bidding is subject to technology faults and issues which are outside the control of the auction company. Bidder(s) are encouraged to use the "Maximum Bid" feature on the bidding platform and lock in their maximum bid amount if they are concerned about technology failure during the auction. The SELLER and/or Auction Company reserves the right to (pause) the online auction bidding in the event of any internal or external technology failure, to preserve the integrity of the auction event and maintain a fair and impartial bidding environment.
- 16) **Soft Close:** If a bid is received within the last 3 minutes of the auction, the auction close time will automatically extend 2 minutes to allow other bidders an opportunity to competitively bid prior to the auction closing. This feature eliminates "snipers" and encourages fair and impartial bidding from all participants.
- 17) **Disclaimer:** All information provided is believed to be accurate; however, no liability for its accuracy, errors or omissions is assumed. All lines drawn on maps, photographs, etc. are approximate. Buyers should verify the information to their satisfaction. Information is subject to change without notice. There are no warranties either expressed or implied pertaining to this property. Real estate is being sold "As-Is, Where-Is" with NO warranties expressed or implied. Please make all inspections and have financing arranged prior to the end of bidding. The Auctioneer reserves the right to bid on behalf of the Seller up to, but

not beyond the Seller's reserve price (if applicable). The property is available for and subject to sale prior to auction. By participating in this auction, Buyers hereby acknowledge that any bid(s) placed by them is a binding agreement to purchase the property, subject to the bid being approved by Seller (if applicable).

- 18) **BUYER'S BROKER FEE:** A Buyer's Broker Fee of (2%) is offered to VA State Licensed Real Estate Brokers under the following conditions: Buyer's agent must contact the Auction company, submit a Broker Participation Form signed by the buyer, and register buyer 48 hours prior to auction date. If these steps have not been completed, no broker participation fee will be paid.
- 19) Pre-Auction Sales: As an agent for the Seller, the Auctioneer must present any and all bona fide written offers to the Seller, which may be created outside of the online bidding platform. Therefore, all properties are subject to pre-auction sales. Pre-auction offers must meet all of the auction terms and conditions and must be submitted to the Auctioneer on the Auction Real Estate Sales Contract, along with the required earnest deposit. Properly submitted offers will be presented to the Seller in a timely manner. Seller may accept or reject such offer at their sole and absolute discretion. When a pre-auction offer is submitted, all properly registered online bidders will be notified that "an offer" has been submitted and on which specific property, however the amount of the offer shall remain confidential. All pre-auction offers must allow a minimum of 24 hours for seller's acceptance. A Broker Fee of (2%) is offered to a cooperating VA State Licensed Real Estate Broker on any pre-auction offers that are properly completed and submitted on the appropriate forms provided by the auction company.

4208


Matt Gallimore – United Country Blue Ridge Land and Auction Owner, Real Estate Broker, Auctioneer, MBA 102 South Locust Street; PO Box 234 Floyd, VA 24091 540-239-2585 Gallimore.matt@gmail.com

Individual State License #'s	
Virginia Auctioneer License #	2907004059
Virginia Real Estate Broker License #	0225062681
North Carolina Auctioneer License #	10250
North Carolina Real Estate Broker License #	311692
Tennessee Auctioneer License #	7095
Tennessee Real Estate Broker License #	350819
South Carolina Auctioneer License #	4757
Firm State License #'s	
Virginia Auction Firm License #	2906000294
Virginia Real Estate Firm License #	0226000240
North Carolina Auction Firm License #	10299
North Carolina Real Estate Firm License #	C35716
Tennessee Real Estate Firm License #	263941

South Carolina Auction Firm License #









# Real Estate GIS Map



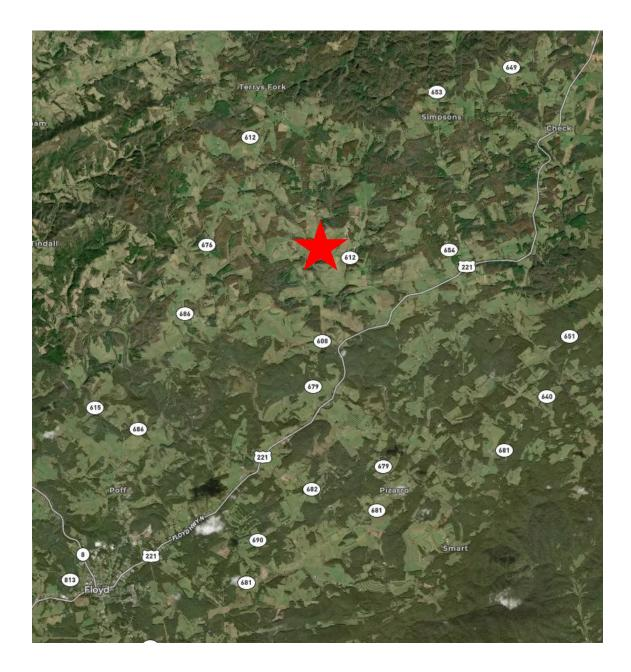


## Neighborhood



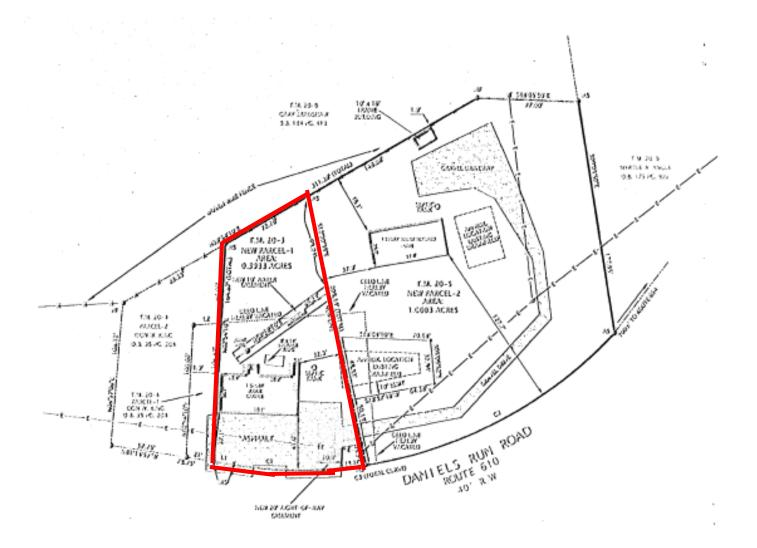


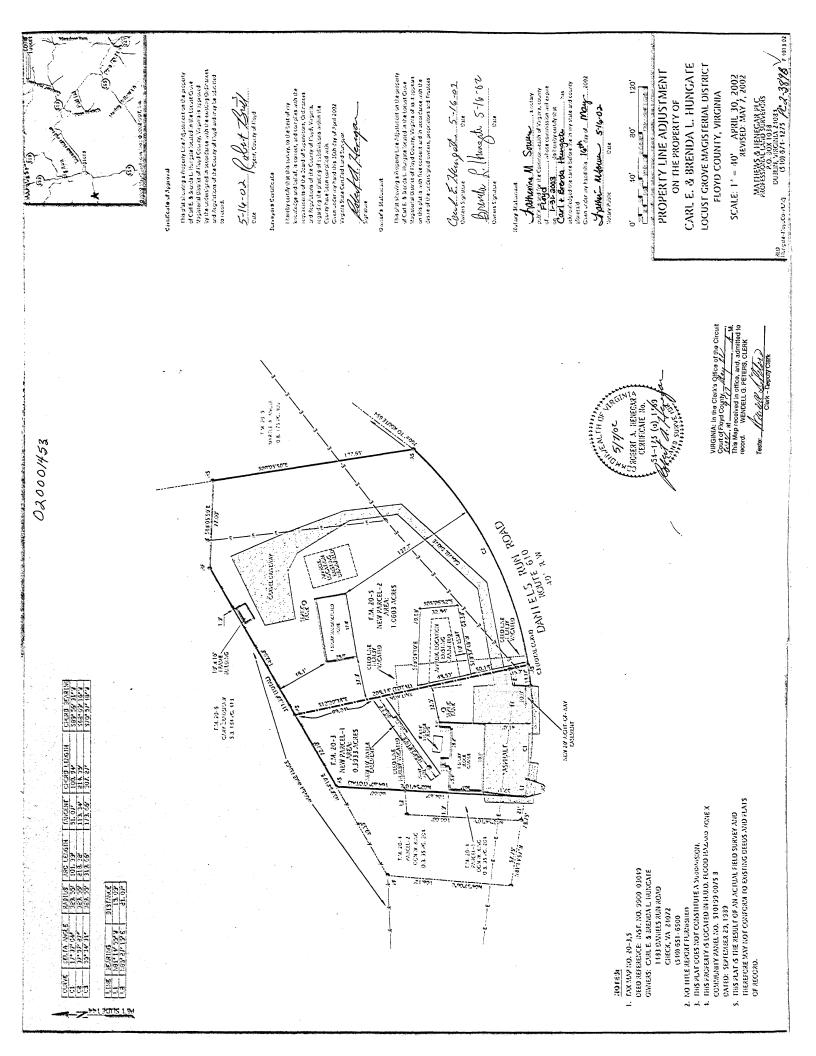
## Real Estate LOCATION





Survey





- PROPERTY

Parcel Record Numbe	r (PRN) <b>4445</b> Town	n/District LOCUST GROVE	Туре	Current Value (2023)	Previous Value (2022)
Account Name	CONNER CHAD R	GROVE	Land	\$16,000	\$16,000
ccount Name 2			Main	\$0	\$0
are Of			Structures		
.ddress1	1475 DANIELS RUN	I RD	Other Structures	\$37,200	\$37,200
.ddress2			TOTALS	\$53,200	\$53,200
ity, State Zip	CHECK, VA 24072			\$55,200	433,200
usiness Name					
ocation Address(es)	OFF 610	VA			
Map Number					
-	ole Circle Block	Parcel Number <b>3</b>			
Map Insert Doub 020	ole Circle Block				
Map Insert Doub					
Map Insert Doub 020 iotal Acres	0.39				
Map Insert Doub 020 otal Acres leed Vill	0.39 DBS-04-0002289				
Map Insert Doub 020 Dotal Acres reed Vill lat	0.39 DBS-04-0002289 LH-15-0000057				
Map Insert Doub 020 otal Acres Peed Vill lat oute	0.39 DBS-04-0002289 LH-15-0000057	3			
Map Insert Doub 020 otal Acres Deed Vill lat oute egal Desc 1	0.39 DBS-04-0002289 LH-15-0000057 NONE	3			
Map Insert Doub 020 otal Acres Deed Vill lat oute egal Desc 1 egal Desc 2	0.39 DBS-04-0002289 LH-15-0000057 NONE	3			
Map Insert Doub 020 otal Acres Deed Vill lat oute egal Desc 1 egal Desc 2 oning	0.39 DBS-04-0002289 LH-15-0000057 NONE	3			
Map Insert Doub	0.39 DBS-04-0002289 LH-15-0000057 NONE BIG RUN PC2-389B F	3			

#### Sales History

Grantor	Sale Price	Instrument	Number of Tracts	Sale Date
CONNER CALVIN R OR CHAD R	\$0	LIST OF HEIRS-15-0000057	1	05/21/2015
	\$126,700	DEED BARGAIN SALE-04-0002289	1	08/17/2004
	\$0	UNKNOWN-99-0003049	1	12/14/1999

#### Land Segments

Seg	Description	Size	AdjRate	Value
1	COMMERC/IND	1.00	\$16,000	\$16,000

#### Main Structures

	Rooms	4	Deprec Schedule	DEPR BY ADJUSTMI	ENT
Main Structure 1	Bedrooms	0	Heated Sq Ft	1,860	
	Cost/Heated SqFt	\$0.00	Constr Style	MISC	
Main Structure Photo	0		Main Structure Ske	tch	
No	Image Avail	able	<i>b</i> 00	54.0' CSA 1860.0 st	60 00 00

Main Structure Attributes

Туре	Code	# Of	Base Rate	Value
AIR COND	NO AIRCOND	1,860	\$0	\$0
ARCH STYLE	MISC	1,860	\$0	\$0
BUILDING TYPE	OTHER (OB)	1,860	\$0	\$0
CONDITION	FAIR	1,860	\$0	\$0
EXT FINISH	CINDER BLK	1,860	\$0	\$0
EXT FINISH 2	-	1,860	\$0	\$0
FOUNDATION	SLAB	1,860	\$0	\$0
FRAME	CINDER BLK	1,860	\$0	\$0
HEAT	STOVE	1,860	\$0	\$0
ROOF MATERIAL	TAR/GRAVEL	1,860	\$0	\$0
STORIES	STORIES	1	\$0	\$0

Main Structure Sections

Sec	% Cmpl	Class	Description	Grade	Area	Story Hgt	Wall Hgt	Repl Cost	Yr Built	Eff Yr	Value
1-0	100	CSA	C/B OR STUCCO ONE STORY	FACTOR	1,860	1.00	0.00	\$0	1960	1960	\$0

#### **Other Structures**

Sec	Description	Class	Grade	Area	BaseRate	Deprec	Story Height	YearBlt	Value
1	SERV STAT	SERV STAT	NO GRADE	1,860	\$20.00	MANUAL	1.00	1960	\$37,200

floyd.cama.concisesystems.com/PropertyPage.aspx?id=4445&direct=1

TAX MAP REFERENCE NUMBER: 20-3 and 20-5 CARL E. HUNGATE, et ux. TO: DEED CALVIN R. CONNER, et al.

THIS DEED made and entered into this 6<sup>th</sup> day of August, 2004, by and between CARL E. <u>HUNGATE</u> and BRENDA L. <u>HUNGATE</u>, husband and wife, parties of the first part hereinafter styled Grantors; and CALVIN R. <u>CONNER</u>, and CHAD R. <u>CONNER</u>, parties of the second part, and CHAD R. <u>CONNER</u>, party of the third part, hereinafter styled Grantees;

#### WITNESSETH:

That for and in consideration of the sum of TEN (\$10.00) DOLLARS and other good and valuable consideration, cash in hand paid by the parties of the second part to the Grantors, the receipt for all of which is hereby acknowledged, said Grantors do hereby bargain, sell, grant, and convey unto the said parties of the second part, as joint tenants with the right of survivorship as at common law as provided for in Section 55-21 of the Code of Virginia, 1950, as amended, with GENERAL WARRANTY and with ENGLISH Covenants of Title, all that certain lot or parcel of real estate with all improvements thereon and appurtenances and rights of way thereunto belonging, situate and being in the Locust Grove Magisterial District of Floyd County, being Parcel 1 containing 0.3933 of an acre as shown on that certain plat of survey by Robert A. Henegar, L.S., dated April 30, 2002. revised May 7, 2002, a copy of said plat of survey being of record in the Clerk's Office of the Circuit Court of Floyd County, Virginia, in PC2-389, and the description contained therein being incorporated by reference herein, and BEING a part of that property which

was conveyed to the Grantors herein, by Deed dated December 14, 1999 from Hugh E. Howard, et ux., said Deed being of record in said Clerk's Office as Instrument No. 99-3049.

FURTHER for and in consideration of the sum of TEN (\$10.00) DOLLARS and other good and valuable consideration, cash in hand paid by the party of the third part to the Grantors, the receipt for all of which is hereby acknowledged, said Grantors do hereby bargain, seli, grant, and convey unto the said party of the third part, with GENERAL WARRANTY and with ENGLISH Covenants of Title, all that certain lot or parcel of real estate with all improvements thereon and appurtenances and rights of way thereunto belonging, situate and being in the Locust Grove Magisterial District of Floyd County, being Parcel 2 containing 1.0603 acres as shown on that plat of survey hereinabove described of record in said Clerk's Office in PC2-389, and the description contained therein being incorporated by reference herein, and BEING the remainder of that property which was conveyed to the Grantors herein, by Deed dated December 14, 1999 from Hugh E. Howard, et ux., said Deed being of record in said Clerk's Office as Instrument No. 99-3049.

There is CONVEYED to the party of the third part, for himself, his heirs, successors, and assigns, a joint and mutual water right along the "waterline" as shown on the said plat, leading from the joint well, along with the 10 foot wide water easement as shown on said plat. Said water right is for the joint and mutual benefit of Parcels 1 and 2 as shown on said plat and shall be perpetual and shall run with the land.

There is CONVEYED to the parties of the second part, their heirs, successors, and assigns, a perpetual easement for the use of the existing drain field on the area which is shown on the said plat and which is located on the southerly and westerly portion of Parcel 2.

There is further CONVEYED to the party of the third part, his heirs, successors, and assigns, a joint and mutual right of way over the gravel driveway leading across the southeasterly corner of the hereinabove conveyed Parcel 1 as shown on said plat. Said right of way shall be for joint and mutual benefit of the Grantees herein, their heirs, successors, and assigns, shall be perpetual, and shall run with the land.

This conveyance is made subject to, without reimposing same, all easements, conditions, covenants, and restrictions of record affecting the subject real estate.

WITNESS the following signatures and seals.

Carl E. Hungate Carl E. Hungate Brendu X. Hungate Brenda L. Hungate (SEAL) (SEAL)

STATE OF VIRGINIA,

COUNTY OF FLOYD, to-wit:

The foregoing instrument was acknowledged before me this  $\frac{164}{16}$  day of August, 2004, by Carl E. Hungate. 31, nauch My Commission Expires: L. Stusher

#### STATE OF VIRGINIA,

----

COUNTY OF FLOYD, to-wit:

	COUNTY OF FLOYD, to-wit:
10 10	The foregoing instrument was acknowledged before me this day of August,
AUG I	2004, by Brenda L. Hungate.
PG0033	My Commission Expires: Auch 31, 2001 Monuca Stuchur Notary Public)
	Prepared by: Dale Profitt, Attorney, P.C. P.O. Box 436, Floyd, VA 24091; (540) 745-3935

VIRGINIA: In the Clerk's Office of the Circuit Court of Floyd County
HUDUDT II 2004 at 1:10 F. M
This Instrument economic and in the conflicted thereto attached
admitted to record of the code in the code in
the amount of \$ 127 00 her been grad
Teste: WENDELL G. PETERS, Clark
Thorde D. Vauetre D.C.
$\bigcirc$

4

----

TAX MAP REFERENCE NUMBER: 20-3 and 20-5

#### CARL E. HUNGATE, et ux.

THIS DEED made and entered into this 6<sup>th</sup> day of August, 2004, by and between CARL E. HUNGATE and BRENDA L. HUNGATE, husband and wife, parties of the first part hereinafter styled Grantors; and CALVIN R. CONNER, and CHAD R. CONNER, parties of the second part, and CHAD R. CONNER, party of the third part, hereinafter styled Grantees;

#### WITNESSETH:

Knob Kd, Pubt UNAVI38 8-18-24 Marted

That for and in consideration of the sum of TEN (\$10.00) DOLLARS and other good and valuable consideration, cash in hand paid by the parties of the second part to the Grantors, the receipt for all of which is hereby acknowledged, said Grantors do hereby bargain, sell, grant, and convey unto the said parties of the second part, as joint tenants with the right of survivorship as at common law as provided for in Section 55-21 of the Code of Virginia, 1950, as amended, with GENERAL WARRANTY and with ENGLISH Covenants of Title, all that certain lot or parcel of real estate with all improvements thereon and appurtenances and rights of way thereunto belonging, situate and being in the Locust Grove Magisterial District of Floyd County, being Parcel 1 containing 0.3933 of an acre as shown on that certain plat of survey by Robert A. Henegar, L.S., dated April 30, 2002, revised May 7, 2002, a copy of said plat of survey being of record in the Clerk's Office of the Circuit Court of Floyd County, Virginia, in PC2-389, and the description contained therein being incorporated by reference herein, and BEING a part of that property which

was conveyed to the Grantors herein, by Deed dated December 14, 1999 from Hugh E. Howard, et ux., said Deed being of record in said Clerk's Office as Instrument No. 99-3049.

P60031 AUG 185

FURTHER for and in consideration of the sum of TEN (\$10.00) DOLLARS and other good and valuable consideration, cash in hand paid by the party of the third part to the Grantors, the receipt for all of which is hereby acknowledged, said Grantors do hereby bargain, sell, grant, and convey unto the said party of the third part, with GENERAL WARRANTY and with ENGLISH Covenants of Title, all that certain lot or parcel of real estate with all improvements thereon and appurtenances and rights of way thereunto belonging, situate and being in the Locust Grove Magisterial District of Floyd County, being Parcel 2 containing 1.0603 acres as shown on that plat of survey hereinabove described of record in said Clerk's Office in PC2-389, and the description contained therein being incorporated by reference herein, and BEING the remainder of that property which was conveyed to the Grantors herein, by Deed dated December 14, 1999 from Hugh E. Howard, et ux., said Deed being of record in said Clerk's Office as Instrument No. 99-3049.

There is CONVEYED to the party of the third part, for himself, his heirs, successors, and assigns, a joint and mutual water right along the "waterline" as shown on the said plat, leading from the joint well, along with the 10 foot wide water easement as shown on said plat. Said water right is for the joint and mutual benefit of Parcels 1 and 2 as shown on said plat and shall be perpetual and shall run with the land.

There is CONVEYED to the parties of the second part, their heirs, successors, and assigns, a perpetual easement for the use of the existing drain field on the area which is shown on the said plat and which is located on the southerly and westerly portion of Parcel 2.

There is further CONVEYED to the party of the third part, his heirs, successors, and assigns, a joint and mutual right of way over the gravel driveway leading across the southeasterly corner of the hereinabove conveyed Parcel 1 as shown on said plat. Said right of way shall be for joint and mutual benefit of the Grantees herein, their heirs, successors, and assigns, shall be perpetual, and shall run with the land.

This conveyance is made subject to, without reimposing same, all easements, conditions, covenants, and restrictions of record affecting the subject real estate.

WITNESS the following signatures and seals.

Carl E. Hungate Carl E. Hungate Brenda L. Hungate Brenda L. Hungate (SEAL) (SEAL)

STATE OF VIRGINIA,

COUNTY OF FLOYD, to-wit:

The foregoing instrument was acknowledged before me this  $\frac{1}{160} \frac{4}{16}$  day of August, 2004, by Carl E. Hungate. Manch 31, 2007 Monica Q. Stushin My Commission Expires:

#### STATE OF VIRGINIA,

-----

COUNTY OF FLOYD, to-wit:

	¥
The foregoing instrument was acknowledged before	me this $\frac{16}{16}$ day of August,
2004, by Brenda L. Hungate.	
My Commission Expires: Arch 3/,	2001
Monica Notary Public	Auchen
Notary Public )	/

Prepared by: Dale Profitt, Attorney, P.C. P.O. Box 436, Floyd, VA 24091; (540) 745-3935

admitted to record 127 00 how boots and Testa: NVENDELL G. PETERS, Clark hond  $\sim$ Ю.C.

#### CONTRACT OF PURCHASE

THIS CONTRACT OF PURCHASE (hereinafter "Contract") is made as of <u>May 26th, 2022</u>, between Chad R Conner, owner of record of the Property sold herein (hereinafter referred to as the "Seller"), and \_\_\_\_\_

(hereinafter referred to as the "Purchaser", whether one or more). The Purchaser was the successful bidder at a public auction of the Property held on this date and this Contract restates the terms of sale announced prior to the auction sale.

- 1. **Real Property.** Purchaser agrees to buy, and Seller agrees to sell the land and all improvements thereon and appurtenances thereto which fronts upon a public street or has a recorded access easement to a public street (hereinafter referred to as the "Property"), located in the County of Floyd, Virginia, and described as:
- 2. Legal Description –

Tax ID # 20-3; Big Run PC2 - 389B; Parcel 1; Consisting of .39 acres and improvements

More Commonly Known As – 1483 Daniels Run Rd., Check, VA 24072

- 4. **Deposit.** Purchaser has made a deposit with the Auction Company, of <u>\$5,000</u> (hereinafter referred to as the "Deposit"). The Deposit shall be held by the Auction Company, pursuant to the terms of this Contract, until Settlement and then applied to the Purchase Price.

#### 6. Required Disclosures.

(a) **Property Owners' Association Disclosure.** Seller represents that the Property is <u>not</u> located within a development that is subject to the Virginia Property Owners' Association Act ("Act") (Virginia Code § 55-508 through § 55-516). If the Property is within such a development, the Act requires Seller to obtain an association disclosure packet from the property owners' association and provide it to Purchaser.

Seller's Initials

The information contained in the association disclosure packet shall be current as of a specified date which shall be within 30 days of the date of acceptance of the Contract by the Seller. Purchaser may cancel this Contract: (i) within 3 days after the date of the Contract, if on or before the date that Purchaser signs the Contract, Purchaser receives the association disclosure packet or is notified that the association disclosure packet will not be available; (ii) within 3 days after hand-delivered receipt of the association disclosure packet or notice that the association disclosure packet will not be available is sent to Purchaser via the United States mail. Purchaser may also cancel the Contract, without penalty, at any time prior to Settlement if Purchaser has not been notified that the association disclosure packet will not be available and the association disclosure packet is not delivered to Purchaser. Purchaser's notice of cancellation shall be either hand-delivered or sent via United States mail, return receipt requested, to Seller. Purchaser's cancellation pursuant to this subsection shall be without penalty. This Contract shall become void upon cancellation and the Deposit shall be refunded in full to Purchaser upon Purchaser's notice of cancellation.

If more than 6 months have elapsed between the date of ratification of this Contract and the Settlement Date, Purchaser may submit a copy of the Contract to the property owners' association along with a request for assurance that the information required by Virginia Code § 55-512 previously furnished to Purchaser in the association disclosure packet remains materially unchanged; or, if there have been material changes, a statement specifying such changes. Purchaser shall be provided with such assurances or such statement within 10 days of the receipt of such request by the property owner's association. Purchaser may be required to pay a fee for the preparation and issuance of the requested assurances. Said fee shall reflect the actual costs incurred by the property owners' association in providing such assurances but shall not exceed \$100.00 or such higher amount as may now or hereafter be permitted pursuant to applicable statutes.

Any rights of Purchaser to cancel the Contract provided by the Act are waived conclusively if not exercised prior to Settlement.

(b) **Virginia Condominium Act.** Pursuant to Virginia Code § 55-79.97, Seller represents that the Property is <u>not</u> a condominium unit. If the Property is a condominium unit, this Contract is subject to the Virginia Condominium Act that requires Seller to furnish Purchaser with certain financial and other disclosures prior to entering into a binding contract. If the required disclosures are unavailable on the date of ratification, Seller shall promptly request them from the unit condominium owners' association and provide them to Purchaser who shall acknowledge receipt in writing upon delivery. If Purchaser fails to receive the disclosures within 15 days after the date of ratification of this Contract or the disclosures are found unacceptable to Purchaser, Purchaser may void this Contract by delivering notice to the Broker within 3 days after the disclosures are received or due (if not received) and Purchaser's Deposit shall be returned promptly.

If more than 60 days have lapsed between the date of ratification of this Contract and the Settlement Date, Purchaser may submit a copy of the Contract to the unit owners' condominium association with a request for assurance from the unit owners' condominium association that there have been no

Seller's Initials

material changes from the previously furnished information from the unit owners' condominium association.

Purchaser may declare this Contract void within 3 days after either receipt of the required disclosures or of notice that there are material changes, or the failure of the condominium unit owners' association to provide assurances (within 10 days after receipt of Purchaser's request) that there have been no material changes.

#### (c) Mechanics' and Materialmen's Liens.

#### NOTICE

Virginia law (Virginia Code § 43-1 *et seq.*) permits persons who have performed labor or furnished materials for the construction, removal, repair or improvement of any building or structure to file a lien against the Property. This lien may be filed at any time after the work is commenced or the material is furnished, but not later than the earlier of (i) 90 days from the last day of the month in which the lienor last performed work or furnished materials or (ii) 90 days from the time the construction, removal, repair or improvement is terminated.

#### AN EFFECTIVE LIEN FOR WORK PERFORMED PRIOR TO THE SETTLEMENT DATE MAY BE FILED AFTER SETTLEMENT. LEGAL COUNSEL SHOULD BE CONSULTED.

(d) **Title Insurance Notification.** Purchaser may wish at Purchaser's expense to purchase owner's title insurance. Depending on the particular circumstances of the transaction, such insurance could include affirmative coverage against possible mechanics' and materialmen's liens for labor and materials performed prior to Settlement and which, though not recorded at the time of recordation of Purchaser's deed, could be subsequently recorded and would adversely affect Purchaser's title to the Property. The coverage afforded by such title insurance would be governed by the terms and conditions thereof, and the premium for obtaining such title insurance coverage will be determined by its coverage.

(e) **Choice of Settlement Agent.** Virginia's Consumer Real Estate Settlement Protection Act provides that the purchaser or borrower has the right to select the settlement agent to handle the closing of this transaction. The settlement agent's role in closing this transaction involves the coordination of numerous administrative and clerical functions relating to the collection of documents and the collection and disbursement of funds required to carry out the terms of the contract between the parties. If part of the purchase price is financed, the lender for the purchaser will instruct the settlement agent as to the signing and recording of loan documents and the disbursement of loan proceeds. No settlement agent can provide legal advice to any party to the transaction except a settlement agent who is engaged in the private practice of law in Virginia and who has been retained or engaged by a party to the transaction for the purpose of providing legal services to that party.

Seller's Initials

Variation by agreement: The provisions of the Consumer Real Estate Settlement Protection Act may not be varied by agreement, and rights conferred by this chapter may not be waived. The Seller may not require the use of a particular settlement agent as a condition of the sale of the property.

Escrow, closing and settlement service guidelines: The Virginia State Bar issues guidelines to help settlement agents avoid and prevent the unauthorized practice of law in connection with furnishing escrow, settlement or closing services. As a party to a real estate transaction, the purchaser or borrower is entitled to receive a copy of these guidelines from your settlement agent, upon request, in accordance with the provisions of the Consumer Real Estate Settlement Protection Act.

#### 7. Standard Provisions.

(a) **Deposit.** If Purchaser fails to complete settlement on or before the Settlement Date, time being of the essence, the Deposit shall be forfeited to the Seller. Such forfeiture shall not limit any liability of the defaulting Purchaser or any rights or remedies of the Seller with respect to any such default, and the defaulting Purchaser shall be liable for all costs of re-sale of the Property (including attorney's fees of Seller), plus any amount by which the ultimate sale price for the Property is less than the defaulting purchaser's bid. After any such default and forfeiture, the Property may, at the discretion of the Seller, be conveyed to the next highest bidder of the Property whose bid was acceptable to the Seller. In the event the Seller does not execute a deed of conveyance for any reason, the Purchaser's sole remedy shall be the refund of the deposit. Immediately upon delivery of the deed for the Property by the Seller, all duties, liabilities, and obligations of the Seller, if any, to the purchaser with respect to the Property shall be extinguished.

(b) **Expenses and Prorations.** Seller agrees to pay the costs of preparing the deed, certificates for non-foreign status and state residency and the applicable IRS Form 1099, and the recordation tax applicable to grantors. Except as otherwise agreed herein, all other expenses incurred by Purchaser in connection with the Contract and the transaction set forth therein, including, without limitation, title examination costs, insurance premiums, survey costs, recording costs, loan document preparation costs and fees of Purchaser's attorney, shall be borne by Purchaser. All taxes, assessments, interest, rent and mortgage insurance, if any, shall be prorated as of Settlement. In addition to the Purchase Price, Purchaser shall pay Seller (i) for all propane remaining on the Property (if any) at the prevailing market price as of Settlement and (ii) any escrow Deposits made by Seller which are credited to Purchaser by the holders thereof.

(c) **Title.** At Settlement, Seller shall convey to Purchaser good and marketable fee simple title to the Property by **Deed of General Warranty**, free of all liens, tenancies, defects and encumbrances, except as otherwise indicated herein, and subject only to such restrictions and easements as shall then be of record which do not affect the use of the Property for residential purposes or render the title unmarketable. If a defect is found which can be remedied by legal action within a reasonable time, Seller shall, at Seller's expense, promptly take such action as is necessary to cure the defect. If Seller, acting in good faith, is unable to have such defect corrected within 60 days after notice of such defect is given to Seller, then this Contract may be terminated by either

Seller's Initials

Seller or Purchaser. Purchaser may extend the date for Settlement to the extent necessary for Seller to comply with this Paragraph but not longer than 60 days.

(d) **Land Use Assessment.** In the event the Property is taxed under land use assessment and this sale results in disqualification from land use eligibility, Seller shall pay, when assessed, whether at or after Settlement, any rollback taxes assessed. If the Property continues to be eligible for land use assessment, Purchaser agrees to make application, at Purchaser's expense, for continuation under land use, and to pay any rollback taxes resulting from failure to file or to qualify.

(e) **Risk of Loss.** All risk of loss or damage to the Property by fire, windstorm, casualty or other cause, or taking by eminent domain, is assumed by Seller until Settlement. In the event of substantial loss or damage to the Property before Settlement, Purchaser shall have the option of either (i) terminating this Contract, or (ii) affirming this Contract, with appropriate arrangements being made by Seller to repair the damage, in a manner acceptable to Purchaser, or Seller shall assign to Purchaser all of Seller's rights under any applicable policy or policies of insurance and any condemnation awards and shall pay over to Purchaser any sums received as a result of such loss or damage.

(f) **Property Sold "As Is".** Purchaser agrees to accept the Property at Settlement in its present physical condition. No representations or warranties are made as to zoning, structural integrity, physical condition, environmental condition, construction, workmanship, materials, habitability, fitness for a particular purpose, or merchantability of all or any part of the Property.

(g) **Counterparts.** This Contract may be executed in one or more counterparts, with each such counterpart to be deemed an original. All such counterparts shall constitute a single agreement binding on all the parties hereto as if all had signed a single document. It is not necessary that all parties sign all or any one of the counterparts, but each party must sign at least one counterpart for this Contract to be effective.

(h) Assignability. This Contract may not be assigned by either Seller or Purchaser without the written consent of the other.

(i) **Miscellaneous.** The parties to this Contract agree that it shall be binding upon them, and their respective personal representatives, successors and assigns, and that its provisions shall not survive Settlement and shall be merged into the deed delivered at Settlement except for the provisions relating to rollback taxes. This Contract contains the final agreement between the parties hereto, and they shall not be bound by any terms, conditions, oral statements, warranties or representations not herein contained. This Contract shall be construed under the laws of the Commonwealth of Virginia.

Seller's Initials

IN WITNESS WHEREOF, the Purchaser and the Seller have duly executed this Contract as of the day and year first above written.

		05/26/2022
Chad R Conner (Seller)		
Purchaser Name		
Address		
Phone #	Email	
		05/26/2022
(Purchase	r signature)	
Purchaser Name		
Address		
Phone #	Email	
		05/26/2022
(Purchase	r signature)	